SOUTH EAST GREENWAY LINKAGE TO GLENMORE

21006-01-108

ROUTE SELECTION AND DESIGN OPTIONS REPORT

for

Kilkenny County Council



May 2023







7 Ormonde Road, Kilkenny, R95 N4FE www.roadplan.ie

Tel: 056 7795800 Email: info@roadplan.ie

TABLE OF CONTENTS

E	XECUTI\	/E SUMMARY	4
1	INTF	ODUCTION	5
2	POL	CY DOCUMENTS AND GUIDELINES	7
	2.1	European Policy and Guidelines	7
	2.2	National and Regional Policy and Guidelines	7
	2.2.1	Project Ireland 2040 National Planning Framework and National Development Plan	
	2018-2	027	
	2.2.2	National Planning Framework to 2040	
	2.2.3	National Development Plan 2021 – 2030	8
	2.2.4 Nation	Dept. for Transport, Tourism and Sport's: "Strategy for the Future Development of al and Regional Greenways – July 2018"	8
	2.2.5	Smarter Travel - A Sustainable Transport Future	9
	2.2.6	National Cycle Policy Framework 2009	9
	2.2.7	Regional Planning Guidelines for the South-East Region (2010-2022)	9
	2.2.8	Regional Spatial & Economic Strategy for the Southern Region	9
	2.2.9	People, Place and Policy — Growing Tourism to 2025 (March 2015)	11
	2.2.10	Fáilte Ireland Strategy for Development of Irish Cycle Tourism 2007	11
	2.2.11	Fáilte Ireland Cycling and Activities Research, 2013	11
	2.2.12	Climate Action Plan (2021)	11
	2.2.13	People, Place and Policy — Growing Tourism to 2025	12
	2.2.14	Action Plan for Rural Development	12
	2.2.15	Rural Development Policy (2021-2025)	12
	2.2.16	National Physical Activity Plan for Ireland	13
	2.2.17	Alignment with Government Policy / Planning Context	13
	2.3	Local Policy Documents	13
	2.3.1	Kilkenny City and County Development Plan 2021 – 2027	13
	2.3.2	Ferrybank-Belview Local Area Plan 2017	15
	2.3.3	Alignment with Local Government Policy / Planning Context	16
	2.4	Environmental Policies and Guidelines	16
	2.5	Implemented Policy on the Greenway	16
	2.6	Design Standards	16
3	PRO	JECT DESCRIPTION	18
	3.1	Scheme Overview	18
	2 2	Aims and Chiectives	20

	3.3	Physical Character of the Greenway Connection Facility	21
4	CON	ISTRAINTS AND OPPORTUNITIES	23
	4.1	Introduction	23
	4.2	Topography and Watercourses	23
	4.3	Environment and Ecology	25
	4.4	Population, Land Use, Zoning, Amenities and Attractions	27
	4.5	Schools and Education Centres	28
5	ROL	ITE OPTIONS	29
	5.1	Glenmore	29
6	PUB	LIC CONSULTATION PROCESS	34
7	ASSI	ESSMENT OF ROUTE OPTIONS	35

EXECUTIVE SUMMARY

This report is the Route Selection Report for the proposed Southeast Greenway Linkage. The report has been prepared by Roadplan Consulting in partnership with Trail Kilkenny and Kilkenny County Council.

The purpose of the report is to identify appropriate locations for new links from the new Southeast Greenway to the village of Glenmore. The purpose of this link is to provide connectivity for both cyclists and pedestrians from the Greenway to the village on the basis that that the introduction of safe and comfortable links would encourage visitors to explore the village and in turn stimulate the economy of the settlement.

This report sets out the project background, the policy guidelines that relate to greenway schemes of this type and the overall aims and objectives of the scheme. The report identifies the constraints, opportunities and areas of interest within the study areas, proposes a number of route options and identifies an emerging preferred route for Glenmore.

The report:

- describes these routes,
- identifies their scoring against the assessment criteria,
- describes the community and stakeholder consultation process carried out and summarises the feedback on the scheme proposals received,
- explains why the preferred route was selected and,
- outlines the next steps in the development of the scheme.

The preferred route has been identified for Glenmore and this runs from the proposed Ballyverneen carpark to the village via the Cappagh Road.



1 INTRODUCTION

1.1 Project Background

The Kilkenny Leader Partnership (KLP) and Trail Kilkenny (TK) initially identified the opportunity to convert the disused railway line from Waterford to New Ross as a Greenway.

Roadplan

This has paved the way for the development of the South East Greenway project by the local authorities of Kilkenny, Wexford and Waterford, with KLP as a critical stakeholder. The local authorities have agreed to collaborate in developing a greenway from Mount Elliott in New Ross to Ferrybank in Waterford City, and it is now under construction.

The Greenway links New Ross at Rosbercon with Waterford at the proposed North Quays development. However, most of the Greenway passes through the South Kilkenny countryside. In order to maximise the potential commercial, economic and recreational benefits from the new Greenway, clearly defined links between the surrounding villages and the Greenway are required. The purpose of the links is to provide connectivity for both cyclists and pedestrians from the Greenway to the village of Glenmore. It is anticipated that the introduction of a safe and comfortable links would encourage visitors to explore the village and in turn stimulate the local economy of the settlement.

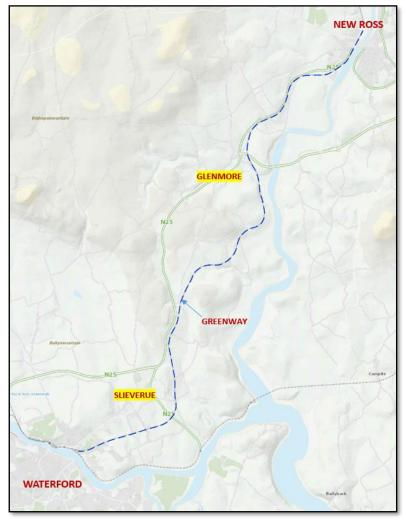


Figure 1.1 - Route of the Southeast Greenway (New Ross to Waterford)

The Project forms part of an overall collaborative vision and strategy for the development of an integrated network of Greenways and Blueways as outdoor recreational amenities, for the Southeast

region. The development of this Project, as part of the overall regional strategy, will attract domestic and international visitors to come, explore and stay in the region. It will connect with existing and planned Greenways and Blueways and will make provision for links to other local cycling and walking trails, tourism attractions/experiences and towns and villages along its route, creating a recreational pathway for use by local communities, attracting both domestic and overseas visitors to the area, providing an economic boost for rural communities, and encouraging and promoting walking and cycling in a safe and controlled environment. Works are well advanced on the construction of the 24km long Greenway.

The aim of this project is to identify route options and then determine the optimum connection routes to link the village of Glenmore with the new Greenway.

2 POLICY DOCUMENTS AND GUIDELINES

The following European, National, Regional and Local Policy Documents and Guidelines contain policies and objectives to promote and develop sustainable transport and cycling initiatives as well as recreational and tourism related objectives.

2.1 European Policy and Guidelines

'Europe 2020 – A Strategy for Smart, Sustainable and Inclusive Growth' puts forward three mutually reinforcing priorities for smart, sustainable and inclusive growth. Sustainable transport strategy is set out under the "sustainable growth" priority, through flagship Initiative: "Resource efficient Europe", which supports a shift towards a resource efficient and low carbon economy.

The TEN-T - Connecting Europe Policy (2014) focuses on connecting Europe through major infrastructure such as rail and roads. It highlights the potential for long distance walking and cycling routes.

European Cyclists' Federation's EU Cycling Strategy: Recommendations for Delivering Green Growth and an Effective Mobility in 2030" is the result of a systematic review of all EU policies related to cycling. The central objectives of the plan are as follows:

- Cycling should be an equal partner in the mobility system
- Grow cycle use in the EU by 50% at an average in 2019/2020-2030
- Cut rates of cyclists killed and seriously injured by half (in km cycled) in 2019/2020-2030
- Raise EU investment in cycling to €3bn in 2021-27; and €6bn from 2028-34.

2.2 National and Regional Policy and Guidelines

2.2.1 Project Ireland 2040 National Planning Framework and National Development Plan 2018-2027

Project Ireland 2040 is the Irish Governments overarching policy initiative for the long-term planning of the State. It is informed by the Programme for a Partnership Government 2016, which recognises that economic and social progress go hand-in-hand, and is made up of the "National Planning Framework to 2040" and the "National Development Plan 2018-2027".

2.2.2 National Planning Framework to 2040

This is the Government's high-level strategic plan for shaping the future growth and development of the country out to the year 2040. It seeks to achieve ten strategic outcomes including the following:

- National Strategic Outcome 3: Strengthened Rural Economies and Communities including an
 objective to "Invest in Greenways, blue ways and peatways as part of a nationally coordinated
 strategy"
- National Strategic Outcome 4: Sustainable Mobility including an objective to "Develop a
 comprehensive network of safe cycling routes in metropolitan areas to address travel needs
 and to provide similar facilities in towns and villages where appropriate."
- National Strategic Outcome 7: Enhanced Amenities and Heritage including an objective to "Invest in and enable access to recreational facilities, including trails networks, designed and delivered with a strong emphasis on conservation"
- National Strategic Outcome 8: Transition to a Low-Carbon and Climate-Resilient Society including developing metropolitan cycling and walking networks and Greenways.

The importance of Greenway developments to support rural job creation is highlighted noting that "the development of Greenways, blue ways and peatways offer a unique alternative means for tourists and

visitors to access and enjoy rural Ireland. The development of a strategic national network of these trails is a priority and will support the development of rural communities and job creation in the rural economy"

2.2.3 National Development Plan 2021 – 2030

The National Development Plan 2021–2030 is the most recent in the series of Government Capital plans and identifies the strategic priorities for public capital investment for all sectors to meet the strategic outcomes of the National Planning Framework.

Investment in activity-based tourism, including Greenways, is identified as be a priority over the period of the National Development Plan. Investment in sustainable travel measures, including comprehensive Cycling and Walking Networks for metropolitan areas, and expanded Greenways is also identified as a priority in delivering a transition to a Low-Carbon society.

2.2.4 Dept. for Transport, Tourism and Sport's: "Strategy for the Future Development of National and Regional Greenways – July 2018"

The Report was published in July 2018, following an extensive national consultations process undertaken in 2017. The Strategy outlines the Irish Government's objective to assist in the strategic development of Greenways to an appropriate standard in order to deliver a quality experience for Greenway users. It recognises the benefits that can arise from the further development of Greenways in Ireland, as a tourism product with significant potential to attract overseas visitors, for local communities in terms of economic benefits, and for all users as an amenity for physical activity and a contributor to health and wellbeing.

The objective of the Strategy is "to assist in the strategic development of nationally and regionally significant Greenways in appropriate locations constructed to an appropriate standard in order to deliver a quality experience for all Greenways users". It also aims to "increase the number and geographical spread of Greenways of scale and quality around the country over the next 10 years with a consequent significant increase in the number of people using Greenways as a visitor experience and as a recreational amenity".

To achieve these objectives, the Strategy requires project promoters to work with Local Communities, Local Landowners, Local Authorities and other relevant State Bodies and organisations to deliver:

- A Strategic Greenway network of national and regional routes, with a number of high-capacity flagship routes that can be extended and/or link with local Greenways and other cycling and walking infrastructure;
- Greenways of scale and appropriate standard that have significant potential to deliver an
 increase in activity tourism to Ireland and are regularly used by overseas visitors, domestic
 visitors and locals thereby contributing to a healthier society through increased physical activity;
- Greenways that provide a substantially segregated off road experience linking places of interest, recreation and leisure in areas with beautiful scenery of different types with plenty to see and do;
- Greenways that provide opportunities for the development of local businesses and economies;
- Greenways that are developed with all relevant stakeholders in line with an agreed code of practice.

The Strategy identifies a 'best practice' approach to the development (i.e. throughout the public consultation and land access processes) and the design of greenways, which the project team has considered and will adopt, where relevant and as far as is practicable.

The strategy emphasises the requirement for early-stage consultation with affected landowners.

The strategy identifies design principles and standards that should be considered throughout the design process and introduces additional design guidance in the form of the *Greenways and Cycle Routes Ancillary Infrastructure Guidelines* which will be applied on this project where applicable and feasible.

Post construction, the strategy proposes an accreditation system, similar to the Sport Ireland trails register, which requires a minimum standard to be met for a Greenway to be accredited.

It highlights the benefits (based on experience to date in the Rep of Ireland) that can arise from the further development of Greenways as:

- a tourism product with significant potential to attract overseas visitors
- · for local communities in terms of economic benefits
- as an amenity for physical activity and a contributor to health and wellbeing.

2.2.5 Smarter Travel - A Sustainable Transport Future

A New Transport Policy for Ireland 2009-2020. Relevant objectives are:

- Action 15 of the plan by striving to create a strong cycling culture;
- Action 17 through exploring opportunities to make a former railway line available for walking and cycling trails.

2.2.6 National Cycle Policy Framework 2009

Ireland's first National Cycle Policy Framework was launched in April 2009. It outlines 19 specific objectives, and details the 109 individual but integrated actions, aimed at ensuring that a cycling culture is developed in Ireland to the extent that, by 2020, 10% of all journeys will be by bike. The project supports the overall aims and objectives of the plan and in particular (but not limited to):

Objective 3: Provide designated rural cycle networks especially for visitors and recreational cycling.

2.2.7 Regional Planning Guidelines for the South-East Region (2010-2022)

The Guidelines acknowledge that current cycling infrastructure in the region is currently limited but outlines an aim to encourage greater shift to cycling/ walking by the promotions of the strategies outlined in the Smarter Travel Policy and the National Cycling Policy Framework as referenced above.

The project will support specific cycling and walking Policy in Section 5:

PPO 5.8 'To promote and facilitate the sustainable development of cycling and walking facilities in the region, including development of 'Slí na Sláinte' and 'Greenways' in urban and rural areas.' To promote the development of cycling by the construction and improvement of cycle links within the region.

2.2.8 Regional Spatial & Economic Strategy for the Southern Region

The Regional Spatial & Economic Strategy (RSES) for the Southern Region will implement the policies and goals of the NPF and NDP. A summary of the regional planning objectives (RPO's) that are relevant to the Glenmore Link project are listed below:

RPO 46 – Digital and Physical Infrastructure in Rural Areas: It is an objective to expedite the completion of infrastructure servicing diverse settlements to support innovation, enterprise start-ups and competitiveness. This includes high quality broadband and mobile communication services to all rural location, water and wastewater facilities for the growth of settlements, sustainable energy supply, enhanced transport including rural public transportation services and greenway waking and pedestrian corridors between settlements.

RPO 53 - Tourism:

b. Promote activity tourism subject to appropriate site selection and environmental assessment processes:

- d. Sustainability develop walking and cycling trails opening greater accessibility to the marine and countryside environment by sustainable modes and promote the sustainable designation and delivery of Greenway and Blueway Corridors.
- e. Facilitate appropriate tourism development and in particular a National Greenways, Blueways and Peatways Strategy, prioritising sustainable projects that achieve maximum impact and connectivity at national and regional levels.

RPO 174 – Walking and Cycling: The following walking and cycling objectives are supported and will guide investment subject to the required appraisal:

- Delivery of cycle routes, Greenway and Blueway corridor projects (subject to appropriate site selection and environmental assessment processes) having regard to the Strategy for the Future Development of National and Regional Greenways July 2018;
- Delivery of high-quality safe cycle route network across the Region and cycling environments (applicable to cities, towns and villages) with provision for segregated cycle tracks;
- Development of a safe cycling infrastructure to cater for the needs of all groups of cyclists, especially new cyclists, school children elderly etc.
- Safe walking and cycling routes especially in the approach to schools;
- Greenways in the Region shall be linked up to a network to improve connectivity within the Region for walking routes and commuter cyclist in addition to recreational amenity functions;
- Creating an safer environment for pedestrians and cyclists off the arterial roads shall be supported by large scale 30 km/h limits (except for main arterial roads) and adequate junction re-design;
- A cycle network that is coherent, continuous and safe, particularly when going through busy junctions;
- Alternative "quiet" routes must be established and signposted for cycling and walking to improve the uptake of active travel;
- Place walkability and accessibility by walking mode as a central objective in the planning and design of all new developments / new development areas, transport infrastructure and public transport services;
- Enhance pedestrian facilities in all urban areas in the region;
- Support sustainable pedestrian and cyclist greenway initiatives and the potential for interconnections between greenways subject to robust site selection processes and environmental assessment processes;
- Support accessibility to walking routes for people with disabilities.
- A buffer distance shall be maintained between walking, cycling, Greenway and Blueway corridors and from costal areas, particularly those subject to current and future erosion, as well as rivers and canals to ensure protection of riparian zones; and;
- Such initiatives shall commit to feasibility and route selection studies with a view to identifying and subsequent avoiding high sensitivity feeding or nesting points for birds and other sensitive fauna.

RPO 201 – National Trails, walking Routes, Greenway and Blueway Corridors: It is an objective to support investment in the development of walking and cycling facilities, greenway and blueway corridors within the region between our Regions settlements and the potential for sustainable linkages to create interregional greenways. Proposals for investment in walking and cycling facilities, greenway and blueway corridors should be based on the rigorous site / route selection studies and Local authorities of environmental assessment, including all necessary reports to assess the potential impact on

development does not contribute to loss of biodiversity. Local authorities and other public agencies shall seek to promote and support access to rural areas including upland areas, forestry, costal areas conjunction with other public bodies, representative agencies and community groups and shall identify and protect existing paths, walkways and rights of way.

2.2.9 People, Place and Policy – Growing Tourism to 2025 (March 2015)

This Government Tourism Policy Statement sets out the Government's primary objective in maximising the services export revenue of the sector. The policy highlights the importance of high-quality facilities for activity-based tourism in the marketing of Ireland as a holiday destination. It notes the government's support for development and improvement of facilities for visitor activities including Greenways.

2.2.10 Fáilte Ireland Strategy for Development of Irish Cycle Tourism 2007

Fáilte Ireland (FI) produced its Strategy for the Development of Irish Cycle Tourism in 2007. It observed that cycle tourism had declined in Ireland since 2000. The FI strategy also referenced research which found, among other things, that:

- Cycling on Irish roads is not perceived to be safe cyclists face dangerous bends, fast cars, intimidating HGVs, more traffic and higher speeds;
- There are very few, if any, traffic-free routes to cater for touring cyclists wanting to leave the cities to discover the countryside or for families who wish to participate in cycling.

The purpose of the FI strategy was to determine how best to renew the popularity of cycling in Ireland, how to encourage visitors to come to cycle in Ireland, and how to ensure that cycle tourism can generate visitor spend in rural areas. It proposed an approximately 3,000km long cycle network running from Donegal along the west, south and southeast coasts and continuing along the east coast as far as the Northern Ireland border.

The Strategy identified the following needs for cycle tourists:

- Safe places to cycle and consideration from other road users;
- Attractive routes with good scenery;
- Well-connected and signposted routes and destinations avoiding long detours;
- Opportunities to visit local attractions and specific places of interest;
- Food, accommodation and refreshments available at intervals, which reflect comfortable distances for stopping off / overnight stops.

2.2.11 Fáilte Ireland Cycling and Activities Research, 2013

In May 2013 Fáilte Ireland commissioned cycling research in order to, among other things, inform the route selection process of the route. Just over 15,000 people surveyed in Germany, France, Great Britain and Ireland. Respondents to this market research identified a beautiful landscape and scenery, and traffic-free cycling and safety of the cycle route as the most important attributes of a tourism cycle route.

This research indicates that directness of route is not a critical factor in the provision of a satisfactory leisure cycle route; picturesque landscapes and traffic free routes with good connections to towns and villages are rated highly.

2.2.12 Climate Action Plan (2021)

The Climate Action Plan 2021 provides a detailed plan for taking decisive action to achieve 51% reduction in overall greenhouse gas emissions by 2030 and setting us on a path to reach net zero emissions by no later than 2050, as committed to the Programme for Government and set out in the

Climate Act 2021. Specific actions identified in the plan which relate to the proposed Glenmore link are noted below:

Action 225: Continue the improvement and expansion of the active travel and greenway network.

Action 227: Construct an additional 1,000km of cycling and walking infrastructure.

Action 228: Encourage an increased level of modal shift towards active travel (walking and cycling) and away from private car use.

2.2.13 People, Place and Policy – Growing Tourism to 2025

The Government's Tourism Policy Statement People, Place and Policy – Growing Tourism to 2025 was published in March 2015. This policy statement is centred on Ireland achieving its full potential as a destination for overseas tourism. It confirms that the Government's aim was that by 2025, Ireland would have a vibrant, attractive tourism sector that makes a significant contribution to employment across the country; is economically, socially and environmentally sustainable, helps promote a positive image of Ireland overseas, and is a sector that people wish to work in. The proposed Glenmore Link and its potential to enhance tourism in the local area is in line with the aims of this document.

2.2.14 Action Plan for Rural Development

The Action Plan for Rural Development contains more than 270 actions to support the economic and social development of rural Ireland. This plan provides a visible, cohesive and coordinated approach across the whole of Government to rural development. Objectives and Actions relevant to the proposed Glenmore Link include:

Pillar 3 Key Objective: Develop and promote Activity Tourism in rural areas through the development of blueways, greenways and other recreational opportunities.

Action No. 169: Enhance Infrastructure on and along the inland navigation system to support increased recreational and economic activity in rural Ireland.

Action No. 170: Through the Rural Recreational Scheme, provide funding for new recreation infrastructure and the maintenance of existing structures resulting in the creation and retention of jobs in rural areas,

Action No. 172: Ensure co-ordination of major outdoor recreation projects with all main State landowners to maximise potential for sustainable tourism in rural areas through the Inter-Agency Group on Outdoor Recreation.

Action No. 196: Encourage the conservation and reuse of historic properties and lettings to tourists in rural communities.

2.2.15 Rural Development Policy (2021-2025)

This document outlines the Government's plan to development the economies of rural places in Ireland. Policy measures relevant to the proposed Glenmore Link are listed below:

Policy Measure 36: Invest in greenways, blueways, walking trails and other outdoor recreation infrastructure to support in outdoor recreational tourism.

Policy Measure 64: Invest in infrastructure, including water and wastewater infrastructure, to support the development of rural towns and villages.

Policy Measure 102: Invest in high quality walking and cycling infrastructure specifically targeted at towns and villages across the country.

2.2.16 National Physical Activity Plan for Ireland

The aim of the National Physical Activity Plan is to increase physical activity levels across the whole population. It aims to create a society which facilitates people whether at home at work or at play to lead an active way of life. Objectives relevant to the Glenmore Link are listed below:

Objective 36: Prioritise the planning and development of walking and cycling and general recreational / physical activity infrastructure.

Objective 37: Explore opportunities to maximise physical activity and recreation amenities in the natural environment.

2.2.17 Alignment with Government Policy / Planning Context

Based on the above review, it is evident that the development of a Link between Glenmore and the South East Greenway would be well aligned with National and Regional policy objectives.

2.3 Local Policy Documents

2.3.1 Kilkenny City and County Development Plan 2021 – 2027

The current adopted development plan is the *Kilkenny City and County Development Plan 2021-2027*. The key issues addressed in this Plan are as follows:

- Contributing towards achieving climate change targets in particular by means of encouraging
 and facilitating a modal shift towards more sustainable travel modes and patterns and an
 increase in renewable energy production, including wind, solar and bio energy, both at a macro
 and micro scale.
- Delivering compact growth in the form envisaged under the NPF and RSES for Kilkenny City, the Waterford MASP area and the towns and villages of the county.
- Facilitate the delivery of increased housing supply from both public and private sources.
- Facilitating the recovery of businesses across the county from the impacts of Covid-19 and helping businesses respond to the challenges presented by Brexit.
- The continued delivery of the Abbey Quarter Masterplan area.
- Facilitating the recovery from the impacts of Covid-19 on the tourism sector in the county and further development.
- Encouraging and supporting sustainable rural development by facilitating sustainable rural settlement patterns that will revitalise and sustain smaller towns and villages whilst continuing to facilitate the housing need of farming families and rural dwellers.
- Delivery of key infrastructure for the City and County to facilitate development.

Relevant key points / objectives within the plan are as follows:

Climate Change

Strategic Aim:

To provide a policy framework with objectives and actions in this City and County Development Plan to facilitate the transition to a low carbon and climate resilient County with an emphasis on reduction in energy demand and greenhouse gas emissions, through a combination of effective mitigation and adaptation responses to climate change

2A - To support and encourage sustainable compact growth and settlement patterns, integrate land use and transportation, and maximise opportunities through development form, layout and design to secure climate resilience and reduce carbon emissions.

2F - To adopt nature-based approaches and green infrastructural solutions as viable mitigation and adaptation measures to reduce greenhouse gas emissions where feasible. The Council will promote and support physical activity, active recreation and an active lifestyle.

Economic Development

- **5C** To continue to develop sustainable high quality tourism, leisure and complementary activities for the City & County with the key stakeholders enhancing the position of Kilkenny as a Hero site within Ireland's Ancient East branding.
- **5E** Invest in public realm to create more multi-functional vibrant and inviting public spaces in urban areas and villages, which will greatly enhance the overall quality of place and act as a catalyst to stimulate private sector development. The public realm will be informed by the Kilkenny Access for All Strategy 2018-2021. The Council will ensure that the maintenance, cleanliness and animation of public spaces is manged in order to encourage visitors to dwell more in these spaces.
- 5F Development of the Kilkenny Greenway as part of the Southeast Greenway in South Kilkenny.
- **5H** Continue the development of projects for submission under the Outdoor Recreation Infrastructure Scheme (ORIS) and other funding schemes (e.g. LEADER Programme).
- **5L** To promote a diverse and sustainable local economy through the designation of sufficient lands for employment related uses, including facilities, to promote SME growth through the local area plans for the District towns.
- **5Q** To improve the accessibility of each of the County's town centres and promote all sustainable modes of transport.
- **5W** To facilitate the regeneration and reuse of derelict buildings in appropriate locations for town centre uses and support the retention and maintenance of heritage premises and shopfronts

Open Space and Recreation

8F - To continue the development of new trails and walkways such as the Castlecomer, Knockdrinna Wood and Ballyhale Looped Walks and the upgrade of others such as the Freshford, Gathabawn and Kilmacoliver Looped Walks and the Nore Valley Walk.

Greenways and Blueways Objectives

- 8J To complete the construction of the Kilkenny Greenway, connecting New Ross to Waterford.
- **8K** To promote and develop the Waterford to Rosslare Greenway in association with Waterford City and County Council and Wexford County Council.
- **8Kb** To undertake a metropolitan-wide Open Space, Recreation and Greenbelt Strategy to include the identification of a location for a regional scale park within the Waterford Metropolitan Area as well as the development of neighbourhood parks and open spaces.

Movement and Mobility

Strategic Aim: To co-ordinate transport and land use planning, reducing the demand for travel and the reliance on the private car in favour of public transport, cycling and walking by providing for a greater mix of suitable uses and by promoting and facilitating the transition to electrification of our transport modes moving away carbon intensive modes to new technologies such as electric vehicles.

- **12A** To plan for and progressively implement a sustainable, integrated and low carbon transport system by enhancing the existing transport infrastructure in terms of road, bus, rail, cycling and pedestrian facilities and interfacing different modes as the opportunity arises.
- **12B** To plan for a transition towards sustainable and low carbon transport modes, through the promotion of alternative modes of transport, and 'walkable communities' together with promotion of

compact urban forms close to public transport corridors to encourage more sustainable patterns of movement in all settlements.

Modal Share Objectives

- **12E** To deliver on sustainable mobility with an accompanying investment in infrastructure to provide for integration between all modes of transport to support the use of sustainable travel choices.
- **12F** Implement strategies to meet the mode share targets during the lifetime of the plan and develop, in conjunction with the NTA, an effective monitoring regime for the implementation and where required, adjustment of the Council's sustainable transport strategy in order to ensure the achievement of the modal share targets referred to under Objective 12G.
- **12G** To achieve a modal shift from the private car to walking or cycling in accordance with the targets in Table 12.1 for County Kilkenny.

Table 12.1 Modal Share targets for County Kilkenny								
Mode Share	Walk	Cycle	Public Transport	Car				
2016	11%	1.2%	8%	65%				
2040 Target	20%	15%	20%	45%				

Cycling Objectives

- 12H To compile a Cycling Strategy for the County
- **12I** To develop a network of cycling and pedestrian routes within Kilkenny city to provide connectivity and provide an alternative to car-based transport.
- **12J** To develop a cycle route between the Eastern Environs and the Breagagh Valley.
- **12K** To investigate the provision of a cycle route along the River Nore Linear Park connecting north of the City with the east and south of the City.
- **12L** To improve cycling infrastructure throughout the city in accordance with the recommendations of the Kilkenny Local Area Transport Plan as resources permit.
- **12M** To reduce the Council's carbon footprint through the implementation of the Council's own cycle scheme, which will encourage staff members to discharge their official duties in a more sustainable way.
- **12N** To carry out an appraisal of each of the District Towns to determine measures to facilitate cycling and walking and improve connectivity within the town particularly from an age friendly perspective.
- **120** To invest in cycling and other smarter travel projects in support of the compact '10-minute city' concept.
- **12P** To provide connections to the Kilkenny Greenway to settlements along its route as the need arises and resources permit.

2.3.2 Ferrybank-Belview Local Area Plan 2017

The latest Ferrybank-Belview Local Area Plan (LAP) came into effect on the 15th of January 2018. Study area of the plan includes parts of the Greenway and its surround.

- **5G** To ensure the creation of access points to the Greenway at its intersection with the N29 in any development proposal at this location.
- **8C** To complete the Greenway and investigate and encourage the creation of access points in any significant future development proposal adjoining the Greenway.

It is an objective of the Council to complete the Greenway from Waterford to New Ross and to facilitate its connection and development to connect to the Waterford-Dungarvan greenway

2.3.3 Alignment with Local Government Policy / Planning Context

Based on the above review, it is evident that the development of a Link between Glenmore and the South East Greenway would be well aligned with Local policy objectives.

2.4 Environmental Policies and Guidelines

The following sections describe a non-exhaustive list of European and national, environmental policy documents and guidelines which were considered when assessing the routes passing through or close to EU designated sites.

2.4.1 EU Directives

The Birds Directive (2009/147/EC) and the Habitats Directive (more formally known as Council Directive 92/43/EEC on the Conservation of natural habitats and of wild fauna and flora) are European Union legislation for the protection of biodiversity and natural habitats. These directives are implemented throughout Europe by way of the Natura 2000 programme, which covers 30,000 protected sites throughout Europe.

EU Regulation on Invasive Alien Species (1143/2014) deals with the issues of, among other things, bringing into the Union, keeping, breeding, transporting and placing on the market, species included on the list of invasive alien species of Union concern (the "Union list").

2.4.2 National

The most important national legislation underpinning biodiversity and nature conservation in Ireland is the Wildlife Act, 1976 and the Wildlife (Amendment) Act, 2000. Currently all bird species, 22 other animal species or groups of species and 86 species of flora are afforded protected status at a national level. It is an offence to kill or injure a protected species, or to disturb their habitat, nest or other breeding/resting place.

The European Union (Natural Habitats) Regulations, SI 94/1997, which have been amended twice with SI 233/1998 & SI 378/2005, transpose the EU directives for the protection of Natura 2000 sites (SACs and SPAs) into Irish national Law.

The 1997 Regulations and their amendments were subsequently revised, enlarged and improved by the Wildlife (Amendment) Act, 2000 and the Birds and Natural Habitats Regulations, 2011.

European Communities Environmental Objectives (Surface Waters) Regulations 2009 (S.I.272 of 2009) and (Amendment) Regulations 2012 and 2015, clarify the role of public authorities in the protection of surface waters also concern the protection of designated habitats.

2.5 Implemented Policy on the Greenway

The following existing documentation are relevant to the planning of the Glenmore Greenway link:

- Design Documents for the Southeast Greenway;
- Southeast Greenway Part VIII Documents;
- Part VIII Documents for Glenmore Car Park.

2.6 Design Standards

Relevant standards and design guidelines appropriate to the proposed design include:

- the NRA Design Manual for Roads and Bridges,
- the DTTaS Design Manual for Urban Roads and Street,
- the DoT Traffic Signs Manual, 2010
- A Guide to Planning & Developing Recreational Trails in Ireland, from National Trails Ireland, DTTAS
- NTA National Cycle Manual,
- Greenway Design and Brand Guidelines DTGACSM
- Rural Cycleway Design (DN-GEO-03047)
- ROI Dept of Transport, Tourism and Sport Greenways and Cycle Routes Ancillary Infrastructure Guidelines (2018).

3 PROJECT DESCRIPTION

3.1 Scheme Overview

A link to the new Greenway is to be provided to Glenmore village.

3.1.1 Glenmore Village

The village of Glenmore is located 8kms south of New Ross and 18 kms north of Waterford City.

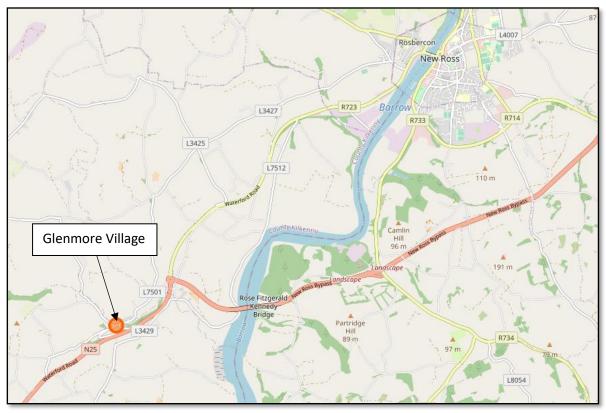


Figure 3.1 Location of Glenmore Village

Approximately 1.8 km northeast of the village, adjacent to the N25 New Ross By-pass at Ballyverneen, it is proposed to provide a purpose-built carpark to service the Greenway. Approval has been gained under Part 8 to construct the car park.



Figure 3.2 Aerial Location Map of Proposed Car Park at Ballyverneen

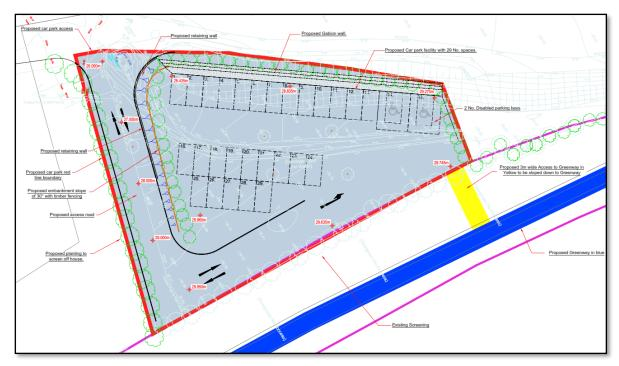


Figure 3.3 Layout of Proposed Car Park at Ballyverneen

It is proposed to create a safe pedestrian and cyclist connection link from the proposed Greenway car park to the village of Glenmore, terminating at the village centre.

3.2 Aims and Objectives

The project partners have identified the following strategic aims aligned to European, National and Local Policies (as outlined in Section 2.0), which set out the core benefits which the development of the greenway route seeks to achieve.

The aims and objectives are mainly Social, Economic and Environmental and are as follows:

- Connect the village of Glenmore to the Greenway and its planned tourism initiatives and infrastructure.
- Create a safe and pleasant amenity along which the local population can commute, socialise, and use as a recreational and leisure facility, and which promotes active lifestyles, physical exercise and participation in outdoor activities.
- Provide connection to existing and planned educational, recreational and leisure facilities such as schools, parks and open spaces, playgrounds, walks and trails, sports clubs and facilities.
- Provide a connection to the South East Greenway route that is safe, comfortable and attractive
 to all user groups (both cycling and walking) and provides a reliable and safe level of service.
- Provide high-quality infrastructure which will attract increased visitors to the area and drive the demand for associated cycling/walking related facilities e.g., cafes, bike hire etc.
- Offer an attractive and cost-effective sustainable alternative to private motor vehicle transport by providing connections between residential areas and areas of employment, commercial centres and recreational facilities.
- Increase the economic contribution of tourism to the local economy and provide a catalyst and
 opportunities for economic growth by providing linkages to the villages to facilitate the growth
 of cycle tourism and the provision of basic facilities such as food, toilets, overnight
 accommodation, retail outlets, bicycle repair, and convenience shops.
- Facilitate access to existing visitor attractions and activities along the route by provision of a lateral links suitable for walking/cycling.
- Achieve an increase in modal shift to more sustainable methods of travel (on foot or by bike) between the communities and destinations linked by the project and enable improved access by active travel means to public transport connections.
- Promote health and wellbeing in the communities connected by the project.
- Enhance road safety for existing vulnerable and non-motorised road users.
- Enhance the cycling tourism offering within the region.
- Contribute to reducing carbon emissions in the area through achieving a rise in modal shift.
- Value and enhance the natural environment by creating a 'green' linear corridor to the benefit
 of wildlife through sensitive landscaping.

It is further intended that these aims and objectives would be met in the most cost-effective way that, where possible, mitigates the impact on private lands and maximises use of available public lands, provided always that the route meets the needs of all user groups and meets the aims and objectives outlined above.

The report *Failte Ireland Marketing Research 2013* provides key findings of relevance to the shaping of aims and objectives for the scheme.

In that research, when domestic and international visitors were asked what makes a good cycling destination, the cycling-specific attributes were not priorities for people. Rather scenery and landscape, attractive towns and villages etc., were more important.

The research revealed that:

Visitors will choose a destination based on the overall experience of what they will see and do
and cycling is an enjoyable means of experiencing those activities. It is important therefore that
any planned route allows visitors to have that rounded holiday experience by incorporating
interesting places to visit.

- This was followed by requirements for traffic free and safe cycling routes, perhaps reflecting
 the large proportion of the market that travels with children. As close to half the users for cycling
 in Ireland travel with children, the importance of delivering trails which meet the needs of this
 market segment cannot be overstated.
- Beautiful scenery is easily the most important destination attribute with respect to cycling. That said, the scenery needs to be varied, as too much of the same thing will become boring.
- Weather also ranks highly in preference however it's not the be all and end all.
- Cycling routes incorporating attractive cities and towns, followed by access to historical/ cultural
 attractions, and destinations that are easy to get to complete the list of attributes required to
 make a good cycling destination.

The implications in relation to the aims and objectives of the route selection and design process are:

- Attractive, and preferably scenic, routes are the main priority amongst both the domestic and overseas markets
- A significant portion of users travel in groups of family or friends with children. This has a
 significant bearing on the infrastructure required, as safe and traffic free cycling is key to this
 market. There is a strong preference for safe and traffic free routes to meet the needs of the
 high proportion of cyclists who travel with children
- Points of shelter are needed to overcome Ireland's weather barrier
- Flat routes are preferred they won't necessarily be boring to dedicated cyclists.

In summary, the routes should be Family-friendly for walking and cycling and be:

- Attractive scenic and interesting
- Safe away from heavy traffic but close to community
- Direct short in length but induce diversion from greenway
- Comfortable surfaced and not steep

3.3 Physical Character of the Greenway Connection Facility

A greenway is a traffic-free route designed exclusively for the use of pedestrians and cyclists. The character of the connection to the South East Greenway will align with the greenway as much as possible and is generally low-key in terms of its impact on the overall landscape of an area and its environmental effects. Greenways tend to be offline, which means they are located entirely off road and traffic free. For the Glenmore connection, some sections may be online within an existing road corridor located within the verge or footway areas.

This greenway connection will generally be constructed as a 3m wide shared-use path, with a bituminous surface to provide a high-quality finish for cyclists. The greenway connection route will seek to follow, in so far as possible, field boundaries and land-holding boundaries, or existing laneways, rivers or other corridors to avoid disturbance to farming activity. The geometry of the facility is flexible and the route will be designed to minimise farm severance or agricultural impacts, apart from the loss of the small area of land forming the scheme footprint.

In constrained areas the path width may be reduced in width through sections where physical limitations such as buildings, boundaries and carriageway kerblines exist. Where possible, appropriate screening in the form of shrubs, plants and/or trees will be planted as part of the greenway connection corridor to create wildlife habitats and to improve the visual quality of the infrastructure.

Figure 3.4 shows the typical cross section proposed for offline sections of the greenway connection and Figure 3.5 shows the typical cross section in online sections.

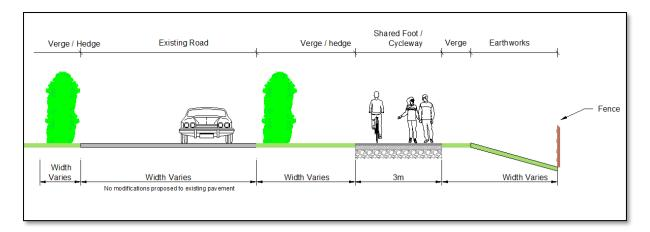


Figure 3.4 Typical cross section - offline

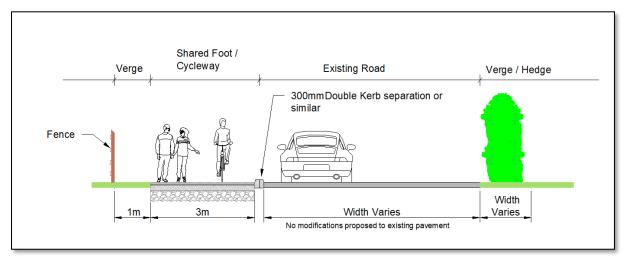


Figure 3.5 Typical cross section - online

A fence will be erected along the greenway connection if required by the adjacent landowner from whom land has been acquired or if deemed necessary for the safe and efficient operation. The fence type would typically be a timbe post and rail fence.

Lighting will be provided in urban areas, but not, in general, in rural sections, except where deemed necessary for the safe and efficient operation, subject to environmental and other restrictions, with any proposed specification being cognisant of, and sympathetic to, the rural landscape setting.

Gradients will be kept as flat as possible subject to existing topographical constraints and will not exceed 5% where feasible. Short sections of up to 10% gradients may be considered in exceptional circumstances. Similarly, the horizontal alignment will be designed for gentle radii and gradual changes in direction, with a minimum radius of 4m.

4 CONSTRAINTS AND OPPORTUNITIES

4.1 Introduction

The preferred route of the completed greenway may be influenced, positively or negatively, by:

- topography physical constraints;
- environmental constraints, mainly ecology and cultural heritage;
- location of trip generators which offer potential for usage;
- · connectivity to settlements and amenities;
- areas of interest, attractions, scenery and amenities that may attract tourists.

4.2 Topography and Watercourses

4.2.1 Glenmore

The topography across the area is typically steeply sloped, with significant hills and escarpments. Levels rise from the estuary – from less than 10m OD at the Glenmore River – to 140m OD at Aylwardstown in the southwest of the area.

The land on the northwest side of the N25 at Glenmore village and the New Ross bypass is very steep, falling from level 40m OD to level 10m OD over a distance of 80m: a gradient of almost 40%.

These features are shown on Figure 4.1.

Rivers and streams area significant features that need to be crossed. Bridges add cost to a project but conversely, they can provide views of or connections to such water features and can be very beneficial to the overall experience of the user.

The Glenmore River is the significant watercourse in the area. It is tidal and is known to have a significant flow during periods of heavy rainfall with overspill onto adjacent lands below the 10m contour. The location of the river is shown on Figure 4.1.



Figure 4.1 Topography of Glenmore (10m contours)

There are lands within the area that benefit from flood protection. These are shown in Figure 4.2. The Benefitted Lands are areas reclaimed by Land Commission Embankments. The Land Commission took charge of a number of embankments as part of its work. These embankments were created by landowners to reclaim land from rivers or the sea, typically in the 19th century.

The principal consequences of these combined constraints are:

- The only feasible connection point to the greenway is on the northeast side of Glenmore; it is
 not feasible to link to the greenway at a point east of the village or southeast because, in
 traversing the hill, the resulting gradients would be too steep.
- Because the wooded area bounding the northwest side of the N25 is so steep, the engineering measures (retaining structure, possible boardwalks etc) would be extensive and the cost of the project would be very high.
- The lands bounding the Glenmore River are subject to flooding. It is not feasible to construct a greenway within the floodplain.
- The cycle links could not compromise lands within the area that benefit from flood protection.

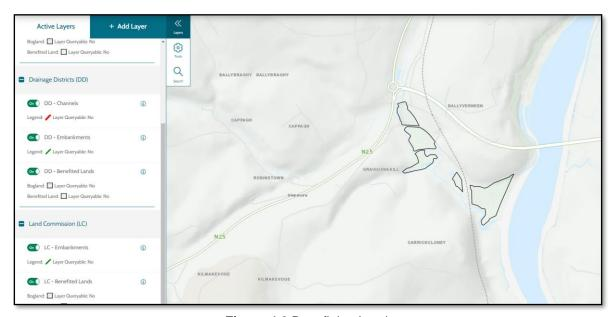


Figure 4.2 Benefitting Lands

4.3 Environment and Ecology

4.3.1 Designated & Protected Areas

Glenmore

The Special Area of Conservation: River Barrow and River Nore SAC site code 002162 was selected as a SAC based on habitats and species listed on Annex I/II of the E.U. Habitats Directive.

The lower reaches of the SAC are also designated as a proposed Natural Heritage Area: Barrow River Estuary, site code 000698.

These designations overlap in parts (i.e. some lands are both designated SAC and pNHA).



Figure 4.3 Designated & Protected Areas of Glenmore

4.3.2 Built Environment and Local Heritage

There are historic buildings and scheduled sites and monuments within the study area that may be constraints to routes. The design of the greenway will need to avoid any significant impacts on these sites.

The National Monuments Service (NMS) database was consulted to provide a list of all features within the Study Area. A map of these features is provided at the following link:

https://www.archaeology.ie/archaeological-survey-ireland/historic-environment-viewer-application

The viewer provides a map of National Monument features that are listed in the Record of Monuments and Places (RMP) (as established under Section 12 of the National Monuments Acts 1930 to 2004) and Architectural features included the National Inventory of Architectural Heritage (NIAH).

Figures 4.4 below shows all the features listed on the NMS viewer, along with the key features identified that are considered relevant to the assessment of the routes.

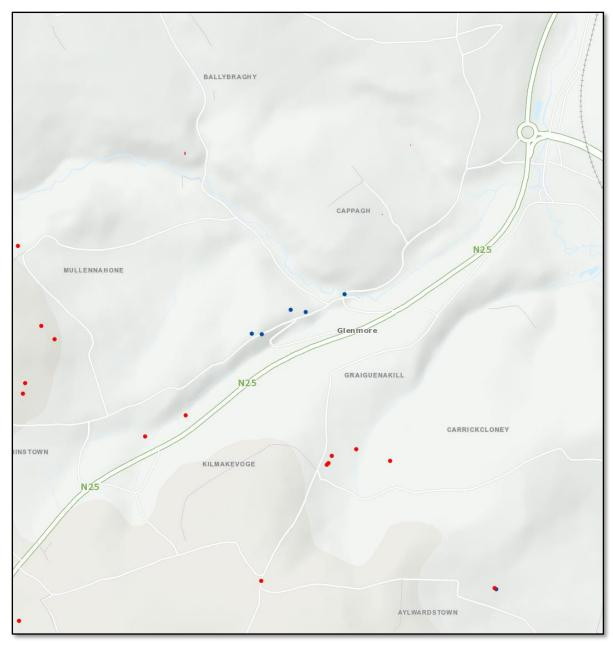


Figure 4.4 Glenmore Cultural Heritage Sites

Glenmore Cultural Heritage Sites: sites indicated by blue dots are Architectural heritage and by red dots are Archaeological heritage.

There is one site of Architectural Heritage within Glenmore village but it would not be significantly impacted on by the project; otherwise there are no cultural heritage assets within the area of the project.

4.4 Population, Land Use, Zoning, Amenities and Attractions

4.5.1 Population

The latest census data (2016) records the following population counts:

• Glenmore - Electoral Divisions Census 2016: Kilmakevoge 433 persons;

People who live in the area offer the greatest potential for year-round use of the links to the greenway.

4.5.2 Existing Roads

The N25 and the New Ross bypass are significant severance lines that would be difficult for pedestrians and cyclists to cross.

There is an existing underbridge beneath the N25. This is a common point at which all route options would converge so that the cyclists are carried beneath the N25 without interaction with traffic on that national road.

4.5.3 **Zoning**

The area of Glenmore village is not zoned for development.

4.5 Schools and Education Centres

Schools are an important consideration for achieving modal shift. Providing a Greenway allowing students, parents and staff to safely travel to school will help shift travel patterns towards more sustainable and healthy models.

The selection of routes will consider proximity to schools where students may be likely to travel by bike, perhaps accompanied by parents or guardians.

Figure 4.5 shows the locations of the school across the Study Area.



Figure 4.5 Glenmore Schools

There are attractions, businesses and employment centres, retail enterprises, social and community outlets in both areas.

Local businesses should benefit from increased visitor numbers generated by the greenway, and new business opportunities, e.g. bicycle rental and bicycle repairs.

Amenities and attractions within the Study Area will provide opportunities for connections with the proposed Greenway. Routes connecting with local amenities and attractions may benefit from the existing trips generated by these facilities by providing potential for modal shift of some of these trips from motorised vehicles to walking/cycling. The additional trips and journeys generated on completion of the Greenway should also help to increase existing visitor numbers.

5 ROUTE OPTIONS

5.1 Glenmore

Figure 5.1 below shows the route options for Glenmore.



Figure 5.1 Glenmore Routes

The routes are predominantly off-line. Where they are shown to be adjacent to a road they are generally within the verge or behind the existing edge line. Acquisition of privately-owned lands would be required for the provision of the route.

All routes converge on the existing underbridge beneath the N25. It would not be feasible for cyclists to cross the N25 elsewhere. Therefore, the route options can be looked at separately for each of the following sections:

- Section 1: Car park to the underbridge
- Section 2: Under bridge to the village.

5.1.1. Section 1: Car park to the underbridge

Figure 5.2 shows the route options for the section between the car park and the underbridge.

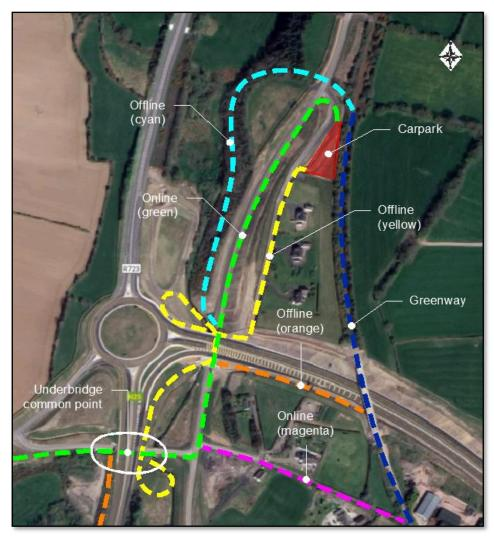


Figure 5.2 Glenmore Section 1: Car park to the underbridge

The following photos indicate the nature of the environment in which the Section 1 routes are located.



A summary of the advantages and disadvantages of the various routes is shown in the following table.

GLENI	MORE NORTHWEST ASSESSMENT				
	Advantages	Disadvantages			
Yellow	Route				
1. 2.	Traffic free Publicly-owned land	1. 2. 3.	Very expensive structures Impact on TII/PPP Circuitous and indirect		
Green	Route (L7513)				
	Direct Relatively inexpensive Public land	1.	Off-road, but on-road through underpass		
Cyan F	Route				
1.	Attractive	2.	Expensive (sloping ground) Indirect Private land Environmental impact		
Orange	e Route				
1. 2. 3.		1. 2. 3.	Potentially expensive structures Impact on TII/PPP Not directly linked to greenway car park		
Magen	ta Route (L7539)				
1. 2.	Direct Publicly-owned land	1. 2.	Road safety on narrow lane used by agricultural traffic is a concern Not directly linked to greenway car park		

5.1.2. Section 2: Under bridge to the village

Figure 5.3 shows the route options for the section between the car park and the underbridge.

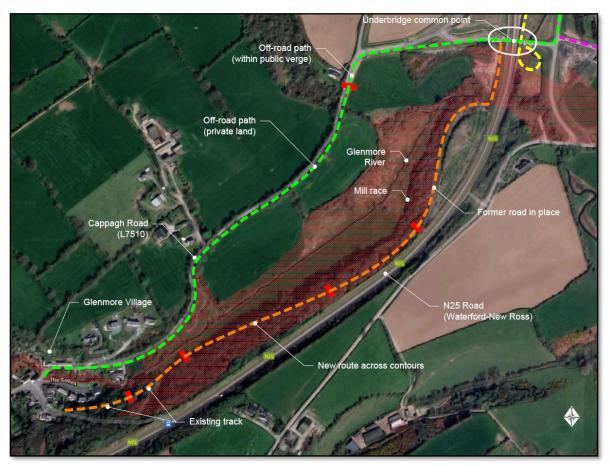


Figure 5.3 Glenmore Section 2: Under bridge to the village

The following photos indicate the nature of the environment in which the Section 2 routes are located.



A summary of the advantages and disadvantages of the various routes is shown in the following table.

GLENMORE SOUTHWEST ASSESSMENT	Г
Advantages	Disadvantages
Orange Route / Magenta Variant	
Attractive Off-road	 Very high impact on SAC Expensive High gradients – difficult cycling Personal safety concerns in wooded areas
Green Route (L7510)	
Attractive Off-road	Minor impact on SAC

6 PUBLIC CONSULTATION PROCESS

A Public Consultation Event was held at which the drawings and proposals were displayed. The public consultation session was advertised beforehand. Display of the routes were mounted at the public consultation venue together with assessments of the route options. Feedback forms were made available for attendees to complete.

The dates and venues of the consultations were as follows:

Date	Venue
1st Public Consultation Event, Glenmore 10th March 2022	Glenmore Parish Hall

Members of the Project Team were present at the event to explain the Project proposals, and drawings to the public.

Sign in sheets were provided at the event and the numbers of signed in attendees are given in the table. It is noted that many people chose not to sign in.

Feedback forms that provided the public with an opportunity to formally comment on the proposals were distributed at the consultation event and the public was encouraged to complete and return these forms.

Landowners on whose lands route options were located were contacted in advance of the public consultation by phone and informed of the scheme and of the route options that would impact directly on their landholdings.

The evening was well attended with possibly 30 to 40 persons attending. Many people chose not to sign the sheet.

Five number submissions were received relating to Glenmore: three number in favour of green route and two number with unstated preference)

7 ASSESSMENT OF ROUTE OPTIONS

7.1. Introduction

The assessment of each route option was carried out with reference to the route specific aims and objectives, and the assessment criteria and scoring matrix described in this section. For each of the criteria, a preamble which describes assessment and scoring process has been provided.

7.2. Route Assessment Criteria

Assessment criteria were used to score the route options and select the preferred route option. Each route has been scored against the assessment criteria, having regard to the project aims and objectives and using a scoring matrix.

For each individual assessment criterion considered, routes have been compared against each other based on a five-point scale, ranging from having significant advantages to having significant disadvantages over other route options. For illustrative purposes, this five-point scale is colour coded as presented in Table 7.1, with advantageous routes graded to 'dark green' and disadvantaged routes graded to 'dark red'. Negative impacts were generally scored in the yellow to red range and opportunities and benefit in the yellow to green range.

Colour	Description
	Significant advantages over the other options
	Some advantages over other options
	Neutral compared to other options
	Some disadvantages over other options
	Significant disadvantages compared to other options

Table 7.1 Route Options Colour Coded Ranking Scale

The views of the public on the respective route options as expressed through the consultation process have been recorded and reflected in the route scoring. Routes which receive negative feedback score lower than those which have neutral or positive feedback.

The assessment criteria are divided into three categories:

- Impacts and Opportunities
- Effectiveness
- Public feedback

The overall assessment for each route is based on a comparative qualitative assessment of how each route ranked under each criterion, considering the relative importance of each criterion and a holistic view on the route's overall performance in the assessment.

7.2.1. Impacts and Opportunities

Every project has impacts on the environment and on people. Projects change the status quo and some impacts are negative in nature. Opportunities are generally the positive impacts and tend to be benefits that are expected to accrue from the project. These can sometimes be in addition to the direct aims and objectives of that project.

7.2.2. Effectiveness

Not all options for a project are equally effective. Some tend to be better in fulfilling the aims and objectives of the scheme. Effectiveness is a key criterion; it fundamentally assesses the quality of service provided to the users which in turn has a significant bearing on the potential use of the route by the cyclist and walker determines the extent to which the aims an objective of the project will be realized. For this reason, the various sub-criteria within the overall criterion of effectiveness are considered separately and not rolled up into a single quality of service measure.

7.2.3. Public Feedback

This project is a public good; it is a development proposal for the benefit of all but particularly for those who live and work in the area. It is essential that those for whom the project is intended have a say in its nature, extent and physical characteristics.

Under these general headings fourteen specific assessment criteria have been identified as follows;

- Modal shift the extent to which the project will give effect to a change to sustainable transport
- The environment impacts on ecology and cultural heritage
- Land requirement impacts on existing and proposed land uses
- Risk particular risks to timescale, project costs and to quality-of-service not captured by the other assessment criteria
- Travel distance the length of the project
- Path gradient the physical gradients of the route
- Attractiveness the attractiveness f the route to the user
- Road safety the road safety characteristics of the route, both actual and perceived.
- Personal safety the personal safety characteristics of the route, both actual and perceived.
- Trip attraction the extent to which the project will attract users
- Construction cost the likely construction cost
- Active travel the extent to which the route give effect to the occurrence of active travel
- Business and economy the extent to which the route give effect to the occurrence of increased business activity including tourism
- Public feedback the feedback received from the public and from landowners on the route.

7.3. Route Assessment

The detailed assessments of the route options for Glenmore are provided in the following tables with separate assessments provided for sections one and two of the overall routes.

For each criterion the impact of each route option assessed relative to other routes is scored as indicated in Table 7.1.

Routes: A: Cy	an B: G	B: Green C: Yellow			ellow	D: Orange E: Magenta		
Assessment Crite	ria		utes	1				
	Α	В	С	D	Е			
Impacts and Opportur						All a la		
Business and Economy						All routes have generally similar characteristics.		
Modal Shift						All routes have similar characteristics.		
Active Travel						All routes have similar characteristics.		
Environmental						The Green (B) route is on the line of the existing recently constructed road. All other routes are on lands that have re-established or undisturbed growth except the Cyan route (A) which goes through undisturbed woodland by the stream.		
Land Requirements						The Green (B), Yellow (C), Orange (D) and Magenta (E) options require no (or little) land other than existing roads. The Cyan option (A) has a significant land requirement.		
Construction Cost						The Cyan route is longest and crosses steeply sloping ground making it expensive. Structures on the Yellow (C: 3 structures) and Orange (D: 2 structures) routes will be quite expensive. The Green (B) and Magenta (E) routes are likely to be cheapest to construct, with the Green being the least cost since it reuses most existing road.		
Risk						The Yellow (C) and Orange (D) routes may have significant impact on the TII PPP, a feasibility risk. Likewise for the Cyan (A) route, there is a risk that environmental impact may be judged excessive.		
Effectiveness								
Travel Distance						The Cyan (A) route is long and might not be used by cyclists because the road is shorter. The Yellow route (C) is circuitous. The other routes are direct and are broadly similar.		
Path Gradients						The Yellow route (C) and the Cyan route (A) are the most undulating. The others are broadly similar.		
Attractiveness						All routes are within an engineered area and considered similar except that the Cyan route (A) traverses an attractive area and is judged best.		
Road Safety						The Yellow (C) and Orange (D) routes have no road crossings and are considered best. The Green (B), Cyan (A) and Magenta (E) routes cross low-traffic local roads and are judged equal.		
Personal Safety						Passive surveillance is poorest on the Cyan (A) route; it is away from houses and roads. Green Route (C) has the best passive surveillance.		
Trip Attraction						All routes generally similar but the Orange (D) and Magenta (E) routes do not link to the car park and so might not attract as many trips.		
Public Feedback								
Public Feedback						The Green (B) route was marginally preferred. The Magenta (E) was least preferred. There was little comment on the other routes.		
D. C						TI 0 B ((B))		
Preferred Route		✓				The Green Route (B) has fewer negative impacts thar other routes, has less environmental impact and received most positive feedback.		

Routes: A: Green B: Orange					
A	Ro	utes			
Assessment Criteria	Α	В			
Impacts and Opportunities					
Business and Economy			Both routes similar.		
Modal Shift			The Orange route (B) is undulating and may be less effective in achieving modal shift.		
Active Travel			Both routes similar.		
Environmental			The Orange route (B) is likely to significantly impact on the SAC, cutting a swathe through the centre of the zoned area. The Green route (A) impacts on the margin of the zoned area close to the village.		
Land Requirements			Both routes require land. The Green route (A) uses the existing verge of the public road for some of its length. The Orange route (B) has much greater land-take.		
Construction Cost			The Orange route (B) has a crossing of the Glenmore River. The Green route (A) crosses a stream. The Orange route (B) requires significant lengths of retaining structures where it runs across the slope of the SAC.		
Risk			The impact of the Orange Route (B) on the SAC would be a significant risk to attaining approval for the scheme.		
Effectiveness					
Travel Distance			Both routes similar.		
Path Gradients			The Orange route (B) significant changes in gradient. The Green route (A) is much flatter.		
Attractiveness			Both routes similar. The view of the SAC from the Green route (A) and the fact that it gets sunshine is considered to offset the attractiveness of the Orange route (B) through the SAC (the Orange route would be dark for much of the year).		
Road Safety			Both routes similar. They are both off-road until they approach the village.		
Personal Safety			The Green route (A) is closer to the road and has better passive surveillance. The Orange route (B) through a wooded area may be perceived to be less safe.		
Trip Attraction			Changes in gradient and potential fears for personal safety on the Orange route (B) could make that route less attractive.		
Public Feedback					
Public Feedback			There was a preference for the Green route (A) and there was negative sentiment towards the Orange.		
Due former of Decert			The Orange Boots has similar if		
Preferred Route	✓		The Orange Route has significantly more negative impacts than the Green, is assessed to be less effective and was less favoured at public consultation.		

7.4. Preferred Routes

As shown in Tables 7.2 and 7.3, in the case of the Glenmore project the green route is the preferred route for both sections.

The layout of the route is shown in Figure 7.1.

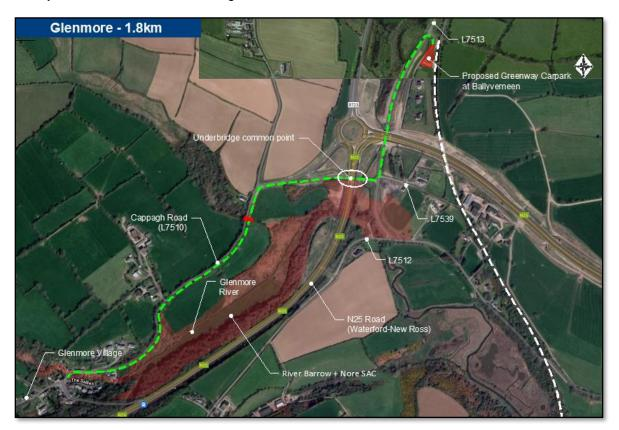


Figure 7.1 Green Route

The preferred route characteristics are:

- The route commences at the proposed car park
- it travels onto the local road and occupies the space of the current roadside verge, probably the eastern verge.
- The route crosses the local road to connect with the Glenmore Road L7501.
- It travels beneath the existing underbridge
- from the underbridge it occupies the existing roadside verge on the south side of the Cappagh Rd as far as the stream.
- it crosses the stream on a proposed culvert
- is then enters the lands on the south side of the Cappagh Rd and is located at the back of the existing roadside hedge.
- within the 50 kilometre an hour zone it exits private lands and passes to the front the existing
 roadside dwelling from where it continues on road / verge within the village. In this area, the
 exact placement of the path will be determined during the design stage. Traffic management
 measures may be required.

The preliminary cost estimate for the green route is €1m (2022 cost). Preliminary cost estimate for the route is based on route length and the number and sizes of structures (e.g. bridges, river crossings).