Review of Kilkenny County and City & Environs Development Plans

&

Preparation of Draft Development Plan 2020-2026

Chief Executive's Report on Pre-draft Stage



September 10th 2018

Table of Contents

1	Introduction				
1.1	PURPOSE AND CONTENTS OF REPORT				
1.1.1	Government Guidelines on Development Plans	2			
1.2	REPORT STRUCTURE				
1.3	PLANNING AND DEVELOPMENT ACT 2000-2018				
1.4	CHIEF EXECUTIVE'S REPORT	4			
1.5	NEXT STEPS				
1.5.1	Preparation of Draft Development Plan				
2	Pre-Draft Consultation Process	7			
2.1	INTRODUCTION	7			
2.2	AWARENESS RAISING	7			
2.2.1	Issues Paper	7			
2.2.2	Stakeholder Notifications	7			
2.2.3	Website development	9			
2.2.4	Youth consultation				
2.3	FORMAL SUBMISSIONS STAGE	10			
2.3.1	Public meetings	11			
2.3.2	Written Submissions	12			
3	Public consultation -Summary & Analysis	13			
3.1	PUBLIC MEETINGS	13			
3.1.1	Kilkenny City Meeting - Tourism, Retail, Heritage	13			
3.1.2	Mullinavat - Renewable Energy and Rural settlement	15			
3.1.3	Ballyragget Meeting - Transportation and Land Use and Econo	mic			
Develop	ment	16			
3.2	RETAIL INFORMATION EVENING	17			
3.3	WRITTEN SUBMISSIONS	17			
4	Chief Executive's Policy Recommendations	94			
4.1	INTRODUCTION	_			
4.2	RECOMMENDED POLICIES TO BE INSERTED INTO THE DRAFT CITY AND COU				
	DEVELOPMENT PLAN				
	Appendix A - Timeframe2				
Appendi	ix B – List of Plan objectives	4			
	Appendix C – List of documents to be considered				
Appendix D - Prescribed bodies9					

1 Introduction

1.1 Purpose and Contents of Report

The purpose of this document is to report on the outcome of the consultation process carried out prior to the preparation of the new Draft Kilkenny City and County Development Plan. This report is submitted to the Council Members for their consideration.

The report forms part of the statutory procedure for the preparation of a new consolidated Development Plan. As such, this report is not intended to give details on all the issues that will be addressed in the forthcoming plan but gives recommendations on the issues to be included or the approach to be adopted as a result of the public consultation exercise.

The review underway at present is of both the Kilkenny City and County Development Plans. Once the various plan preparation and public consultation phases are completed, it is anticipated that the Kilkenny County Development Plan 2020 – 2026 will be adopted in 2020. This document will be made up of a number of volumes, one of which will be the City Plan. It will be a constituent part of the "Kilkenny City & County" Development Plan. It will have the same level and status as the current City Plan. The difference being that it is now prepared and adopted by the County Council as opposed to the Borough Council which was abolished under the reform of Local Government in 2014.

1.1.1 Government Guidelines on Development Plans

In 2007, the Minister for the Environment, Heritage and Local Government issued Guidelines to Planning Authorities on the preparation of Development Plans¹.

The Guidelines state that high quality development plans lie at the heart of a high quality planning system. The guidelines set out a framework within which development plans will achieve high standards in:

- how they set out their aims and objectives,
- how they are produced,
- how they are presented, and
- how they are implemented and monitored.

The guidelines have a number of key messages. These are that:

2

¹ Development Plans, Guidelines for Planning Authorities, DoEHLG, June 2007

- Development plans should be strategic
- Development plans should be a catalyst for positive change and progress
- Development plans should anticipate future needs on an objective basis
- They have a key role in protecting the environment and heritage
- It is essential that there is consistency between plans and strategies at different levels
- There should be broad ownership of the development plan
- Diverse community needs should be addressed

Local authorities must have regard to the Government Guidelines in the process of preparing Draft Development Plans.

1.2 Report Structure

Part 1 of this report consists of an introduction. This part sets out the requirements for the Chief Executive's Report under the Planning and Development Act, 2000 (as amended) and describes the next steps in the process of making the new County, City and Environs Development Plan.

Part 2 outlines the various elements of the pre-draft consultation process, including the advertising and awareness campaign, the public consultation meetings and development of the website.

Part 3 consists of an analysis and summary of the issues raised at the public consultation meetings, on the website, and in the written submissions. This part includes the Chief Executive's opinions and recommendations on the issues raised.

Part 4 contains the Chief Executive's recommendations for policies to be contained in the Draft County & City Development Plan.

Appendices are attached to this report as follows:

- Appendix A sets out the indicative time frame for the preparation of the Draft County & City Development Plan.
- Appendix B sets out the matters which must be included in a Development Plan, as well as those matters that may be included.
- Appendix C is a list of all documents which will be considered in the formulation of the Plans
- Appendix D consists of a list of prescribed bodies who were informed of the review of the Development Plans.

1.3 Planning and Development Act 2000-2018

The Planning and Development Act 2000-2018 requires that all plans contain a Core Strategy and Settlement Hierarchy which determines the allocation of population targets in accordance with the Regional spatial and Economic Strategy. The National Planning Framework also makes provision for Waterford as a Metropolitan area with its own Metropolitan Area Strategic Plan (MASP), which will include parts of South Kilkenny and the Ferrybank/Belview Area in particular. The act further determines that the Chief Executive's Report on predraft submissions shall not refer to a submission relating to a request or proposal for zoning of particular land for any purpose².

1.4 Chief Executive's Report

The Chief Executive is required to prepare a 'Chief Executive's Report' on the submissions and observations received and the matters arising out of any consultations. This report shall:

- list the persons or bodies who made submissions as well as any persons or bodies consulted by the authority,
- summarise the issues raised in the submissions and during the consultations, where appropriate,
- give the opinion of the Chief Executive to the issues raised, taking account of (a) the proper planning and sustainable development of the area, (b) the statutory obligations of any local authority in the area, and (c) any relevant policies or objectives of the Government or of any Minister of the Government, and
- make recommendations on the policies to be included in the draft plan.

1.5 Next Steps

The Chief Executive's Report must be submitted to the Members of the Planning committee of the Planning Authority Authority or a consideration. Members may then issue directions to the Chief Executive regarding the preparation of the Draft Development Plan (Section 11(4)(d)). These directions might consist of concerns that Members would like to see addressed or policies or objectives that Members would like to see incorporated into the Draft Plan. Any such directions must be strategic in nature, consistent with the draft core strategy, and shall take account of the statutory obligations of any local authority in the area and any relevant policies or objectives of the Government or of any Minister of the Government. The Chief Executive shall comply with any such directions. The issue of land use zoning cannot form part of those directions at pre draft stage.

_

² Planning and Development (Amendment) Act 2010, Section 11(4)(b)(ii)

In issuing directions, Section 11 (4)(f) of the Act states that the Members shall be restricted to considering the proper planning and sustainable development of the area to which the development plan relates.

Temporary suspension of the review process:

Notwithstanding the above, it is however anticipated that section 12 of the of the Planning and Development (amendment) Act 2018 will commence prior to this issuing of directions, thus amending Section 11 of the principal Act by inserting Section 11(1)(b)(ii). In accordance with this section, all Development plan reviews which have not progressed as far as a draft plan being submitted to the members shall be suspended pending the making of the Regional Spatial and Economic Strategies. As the Kilkenny review has not progressed to draft stage, it is anticipated that, upon the commencement of the relevant section of the act, Kilkenny will accordingly suspend the process to no later than 13 weeks following the making of the Southern Regional Spatial and Economic Strategy.

1.5.1 Preparation of Draft Development Plan

Section 10 (2) of the Planning and Development Acts, 2000-2018 sets out the mandatory objectives which must be included in a Development Plan. These include objectives for the zoning of land, the provision of infrastructure, the conservation and protection of the environment (including water), and the integration of the planning and sustainable development of the area with the social, community and cultural requirements of the area and its population, etc. Other non-mandatory objectives are also referred to in the Planning Act. All of these objectives are set out in Appendix B of this report.

Information/studies/requirements which will feed into the Draft Plans include:

- National and Regional plans, policies and guidelines, including the National Planning Framework, the Southern Regional Spatial and Economic Strategy and all Government Guidelines to Planning Authorities. A list of these documents is attached at Appendix C.
- Members' Directions
- The outcome of the public consultation process
- Background studies which are currently ongoing including;
 - o Strategic Environmental Assessment
 - o Strategic Flood Risk Assessment
 - o Natura Impact Assessment (Appropriate Assessment)
 - o Revision of Housing Strategy based on Housing Needs Demand Assessment (HNDA)

- o Wind Energy Strategy
- o Retail Strategy review
- o Rural Housing policy review
- o Masterplan to replace the Loughmacask Local Area Plan
- Other plans and studies as the need arises during the review process.

Members will have an **8 week** period within which to consider the CE's proposed Draft Plan, following which the plan will be put on display for a further round of public consultation. A report by the Chief Executive on the outcome of the Draft Plan consultation will be considered by the Members, following which either (a) the Plan will be made or (b) material alterations will be made to the Draft Plan. If material alterations are made, there will be a further public consultation period regarding these and a further report will be prepared for Members' consideration. This will be followed by the making of the Plan. As stated above, Appendix A sets out an indicative timetable for the preparation of the Development Plans.

2 Pre-Draft Consultation Process

2.1 Introduction

The Pre-Draft consultation stage was divided into two parts; the awareness raising stage and the formal submissions stage. The awareness raising stage started in early 2018 and the formal stage in April 2018. The formal stage concluded on the 15th of June for public submissions and 22nd August 2018 for statutory bodies. The informal information gathering stage will run until the publication of the draft.

2.2 Awareness raising

The awareness raising process comprised several elements:

- Publication of Issues Paper
- Stakeholder Notifications
- Publication of Guide to Making a Submission
- Website development
- Youth consultation

2.2.1 Issues Paper

In order to raise awareness and outline the issues involved for interested people, groups and organisations, a document entitled "Kilkenny County Development Plan – Pre-draft issues paper" was published and made available through the Planning Department, Area Offices, libraries and on the Council's websites.

In addition another short document, entitled "Guide to Making a Submission to the Development Plan" was also published.


2.2.2 Stakeholder Notifications

A number of methods were used to raise awareness of the publication of the Issues Paper and to encourage attendance at the public meetings and the making of submissions. These included:

- Newspaper notices in the Kilkenny People (18th April, 16th May)
- Communication with various agencies and prescribed bodies, including the PPN, informing them of the review and inviting submissions and observations (refer to Appendix D).
- Notice to local radio stations 3rd May 2018
- Interview live on air by Denis Malone, Senior Planner, with Edwina Grace of KCLR on 16th May

• Emails to all registered Consult users (19th April, 2nd May, 10th May to 1,041 users)

- Posters sent to libraries for their notice boards
- Notice sent in Library notes 9th May 2018
- Notice included in Heritage News & Events newsletter (May 4th 2018)
- Newspaper article an article was published in the *Kilkenny People* on the 18th May 2018 in order to generate interest and awareness around the Development Plan, and to encourage attendance at the public meetings, entitled "Development Plan Review gets underway".
- Social media Notifications-During the course of the Predraft Public Consultation for the review of the City & County Development Plan the Forward Planning Team engaged in a social media campaign to highlight the publication of the Predraft Issues Paper and the public consultation roadshow that was taking place across the County. From the 9th of May 2018 to the 15th of June 2018 Twitter and Facebook posts were published advising people of the consultation, inviting submissions and also notifying people of the various times and dates for the public consultation evenings in Kilkenny City, Mullinavat and Ballyragget. Overall, a series of 10 'tweets' and Facebook posts were published with each generating an average of 1200+ views, with a spike in views on the tweet on May 15th of ca. 3770 views which illustrates a high level of engagement.



2.2.3 Website development

A dedicated website was used to generate interest and provide for a clear understanding of the plan; http://ourplan.kilkenny.ie/. This linked to the Council's consultative portal: http://consult.kilkenny.ie/, where submissions are made to all the Council's consultations. The Issues paper was displayed on both the Ourplan website and the Consultation portal.

By registering with the Consultation portal http://consult.kilkenny.ie/, users could opt in to receive updates and news on upcoming consultation periods automatically.

Between the 1st April and the 15th June 2018, a total of 885 users visited the Ourplan site, with a total of 2,666 page views. This was on average 2.4 pages per session, and an average session duration of 2 minutes.

The top 10 locations in Ireland for users was:

- 1. Dublin
- 2. Kilkenny
- 3. Waterford
- 4. Cork
- 5. Wexford
- 6. Wicklow
- 7. Cavan
- 8. Carlow
- 9. Kildare
- 10. Galway

For the same period, there were 387 page views for the Issues Paper on the consultation portal.

2.2.4 Youth consultation

In line with Section 11(2) of the Planning and Development Act, and the statement that children, or groups or associations representing the interests of children, are entitled to make submissions or observations to the review of the Plan, the Forward Planning team took a proactive approach to engaging with the GAA, in the context of their juvenile facilities, and Comhairle na nÓg.

2.2.4.1 GAA

The Forward Planning Section, met separately with the three Kilkenny City Clubs as regards their juvenile numbers and their need for future expansion to accommodate same. In each meeting the clubs were requested to outline their

short and medium term growth needs. Issues around the location of future pitches and access routes to and from the pitches to facilitate walking and cycling for juveniles were discussed. The Planning Authority took on board the clubs' aspirations and will endeavour to ensure that these are enabled in the plan.

These meetings took place as follows:

- 1. James Stephens GAA club 1st of August 2018
- 2. Dicksboro GAA club 2nd of August 2018
- 3. O'Loughlin Gaels GAA club 3rd of August 2018

2.2.4.2 Comhairle na nÓg

Two members of the Forward Planning team, Nicolaas Louw, SEP and Caitríona O'Sullivan EP, met with Comhairle na nÓg (9 members present) on the afternoon of the 19th June 2018. The main topic addressed was cycling, and the aim was to explore the barriers to cycling as perceived by young people.

Format

Nicolaas Louw began by outlining briefly what a Development Plan is and how it affects young people, touching on transport infrastructure and the provision of recreational facilities.

Discussions touched on the use of various modes of transport by juveniles to access both schools and recreational facilities. From the discussion it was evident that there is still a very low uptake of cycling amongst the youth and the discussions further explored the reasons for same. Concerns raised by the participants included safe bike parking, safe pedestrian crossing points on the ring road and a lack of cycle lanes and streetlights where pitches are located out of town.

Cycle lanes and bicycle parking were highlighted as being two areas which would improve the take up of cycling in this age group.

2.3 Formal submissions stage

The formal submissions stage ran from the 20th of April 2018 until the 15th of June 2018. Statutory bodies were given an additional period until the 22nd of August 2018 to make submissions. Three public meetings were held during this period. As set out in Section 2.2 above, formal notice of the schedule of public meetings was published in the Kilkenny People, was sent to the registered users on consult.kilkenny.ie, was published on the Ourplan website, and was notified via Facebook and Twitter.

2.3.1 Public meetings

A total of three public meetings were held, one in the City, one in the north of the county (Ballyragget) and one in the south (Mullinavat). These Information Evenings included a general discussion of the Development Plan review process, and then focussed on specific but relevant themes. The meetings, chaired by KCLR's John Purcell, included guest speakers who spoke on the themes. The themes and speakers are set out below.

Date	Venue	Theme & Guest Speaker	Number of attendees
10/05/201 8	Kilkenny City Hall	 Development Plan Overview- Caitriona O'Sullivan, Forward Planning, Kilkenny County Council Tourism, Brian Tyrell, Kilkenny County Council A Retailers view- Martin Costello, Murphy Jewellers Heritage Council- Colm Murray, Heritage Council 	60
16/05/201 8	Mullinava t Communi ty Centre	 Development Plan Overview – Caitriona O'Sullivan, Forward Planning, Kilkenny County Council Renewable Energy – Declan Keogh, 3CEA Rural Settlement – Nicolaas Louw, Forward Planning, Kilkenny County Council 	21
22/05/201 8	Ballyragg et Communi ty Centre	 Development Plan Overview Nicolaas Louw, Forward Planning, Kilkenny County Council Land Use and Transportation – Owen Shinkwin, National Transport Authority Economic Development -Brid Hynes, Economic Development, Kilkenny County Council 	23

Those present at these sessions were invited and encouraged to make written submissions covering issues which they felt needed more detailed discussion. In section 3.1 below please find the issues dealt with at the meetings. Following

each public meeting, the presentations as given were uploaded to the site with the slides and associated audio. This made the presentations accessible to a wider audience.

2.3.2 Written Submissions

A total of 55 written submissions were received to the process The topics commented on were wide ranging but salient topics included the extractive industry, the need for an environment that promotes wellbeing, support for retail needs, tourism, transport and mobility, rural development, infrastructure needs (incl. green), environment and climate change and renewable energy. Of note is that five submissions were received supporting increased areas for wind energy development. However, two submissions were also received seeking restrictions to the development of wind farms in particular areas. Each of the written submissions is addressed in detail in Section 3.

3 Public consultation -Summary & Analysis

This section comprises an examination of the main concerns expressed through the public meetings and the written submissions. The Council wish to express their appreciation and thanks to those who made submissions and/or attended the public meetings.

3.1 Public meetings

As stated in Chapter 2 above, a total of 3 public meetings were held around the county, and a broad range of opinions and comments were expressed. What follows is not intended to be an exact record of what was said at each meeting, but all comments were analysed and the broad themes summarised under a series of headings. The opinion of the Chief Executive in relation to each issue is expressed through the categorisation of each comment into the following three categories:

- 1. The Development Plan will include or support
- 2. The review of the Plan will examine this issue
- 3. Not a Development Plan issue

3.1.1 Kilkenny City Meeting – Tourism, Retail, Heritage

Heading	Issue Raised	Chief
		Executiv
		e's
		Recomm
		-
		endation
		1 2 3

General Concerned about rolling City Plan into County				
	will City Plan be LAP? (See Section 1.1)			
	Will the Municipal District have any level of control			
	over city focus that goes forward into county plan			
	(See Section 1.1)			
	Welcome the public meeting, need to engage more			
	thoroughly with younger people - schools and			
	Comhairle na nOg			
	Universal access			
	Dublin bursting at seams. Opportunity in this for			
	Kilkenny. Take a long term view, with vision. Tech			
	companies trying to get into Dublin. Take a large			
	area of land, for IDA park - could attract FDI. Could			
	be destination of choice after Dublin.			
Mobility	Kennyswell Road - traffic - solution would be to			
Manageme	complete the Ring Road			
nt	Oxford, Cambridge etc have park n ride. Build ring			
	road.			
	Shared space does work			
	Tourism Strategy - does this become part of Dev			
Tourism	Plan?			
Tourisin	Kilkenny Civic Trust – funding of Rothe House – is			
	Civic Trust body to fund Rothe House?			
Other	Living City Initiative – not fit for purpose			
	Planning enforcement on shopfronts - can this be			
	adopted more rigorously in the Plan?			
	Vacant site levy - what role will this take in Dev			
	Plan?			

Some vacant sites in Western Environs have not been targeted		
Try and reduce light impact in City as a whole		

3.1.2 Mullinavat – Renewable Energy and Rural settlement

Heading	Issue	1	2	3
General	Mullinavat, status of the settlement boundary.			
Renewable	Will the CDP include policy on eco villages?			
Energy				
Rural	Provide affordable Houses outside of main towns			
settlement	In Thomastown the only houses available to buy are in			
	Mount Juliet			
	Regeneration in Callan and Thomastown, these towns			
	should be looked at for opportunities to adapt units in			
	these areas close to schools			
Issues with derelict buildings nationally and tax				
incentives offered, with the objective to rejuver				
	these areas?			
Other	Where does the Council come in - in terms of social			
	housing? People should not have to leave rural areas.			
	10% for social housing must inc. Disability housing,			
	costing more to carry out works to these houses to			
	adapt to user			
	Issue of buying houses in areas at risk of flooding?			

Loans should be made available		

3.1.3 Ballyragget Meeting - Transportation and Land Use and Economic Development

Heading	Issue	1	2	3
Economic	Loss of staff in Glanbia due to lack of housing			
developme	(accommodation) in the locality. Affecting students &			
nt	staff. People commuting from as far as Dublin to			
	work in Glanbia in Ballyragget.			
	Employment rate for KK? Wages an issue, can't			
	afford to live, unable to survive average family			
	implications for HAP (Housing Assistance Payment).			
	Is there a way of incentivising the use of vacant			
	houses or derelict sites?			
	Renovation of old premises & bringing vacant units			
	back to use			
	Is there restrictions on planning permission for			
	people from the area			
	Run down units? Can the Council not intervene?			
	Many units in the town have been left idle and this			
	affects the appearance of the town			

3.2 Retail Information Evening

A Retail Information Evening was held on the 29th May 2018 in the Town Hall, Kilkenny, with the members of the Kilkenny Chamber of Commerce. A further meeting took place on the 13th September. This report predates that meeting and therefore it was not possible to document the outcomes.

This workshop concentrated on the economic elements of the Development Plan. A number of issues were raised by the participants as summarised under various headings below.

3.3 Written submissions

A total of 55 submissions were received, each of which is summarised in the table below. All the issues raised are summarised in the column first, whereafter in the adjoin column the recommendations of the Chief Executive in relation to those issues are outlined. Of note are the submissions by statutory bodies included as follows;

- P8 -Transport Infrastructure Ireland (TII)
- P35 -Department of Culture, Heritage and the Gaeltacht
- P46 -Southern Regional Authority.

List of submissions

Ref. No	Name/Group	
CDP-1	Christopher Heltzel	
CDP-2	Charles Wani	
CDP-3	Liam Smyth, Irish Concrete Federation	
CDP-4	Kathryn Reilly, Irish Heart Foundation	
CDP-5	Phil Funchion	
CDP-6	EPA, Tara Higgins	
CDP-7	Ted Walsh	
CDP-8	TII	
CDP-9	Pat Boyd	
CDP-10	Kilkenny Chamber of Commerce	
CDP-11	Marion Battle	
CDP-12	Anthony Dunne	
CDP-13	Alex Wilsden Jnr	
CDP-14	Liz Nolan	
CDP-15	Vincent Dempsey	
CDP-16	Richard Walsh	
CDP-17	Thomastown Paddlers	
CDP-18	Mary Quigley	
CDP-19	Denis & Maura O'Leary	
CDP-20	Cllr Patrick McKee	
CDP-21	Conor Walsh	
CDP-22	Cormac O'Sullivan (ART GENERATION)	
CDP-23	Fran Coogan	

CDP-24	Caiseal Conservation Committe		
CDP-25	Cllr Patrick Dunphy		
CDP-26	SLR Consulting (Roadstone)		
CDP-27	Mary Brennan (An Taisce KK)		
CDP-28	Liam Fennelly		
CDP-29	Leslie Ward		
CDP-30	Elaine Khan (Coillte)		
CDP-31	Irish Water		
CDP-32	Michael Morris		
CDP-33	Milo Power		
CDP-34	KLP (Caroline Crowley)		
CDP-35	DAU Department of Culture, Heritage and the Gaeltacht		
	Matthew McRedmond (Marie		
CDP-36	Brannigan)		
CDP-37	Frank Ronan (Port of Waterford)		
CDP-38	John Woods		
CDP-39	Tesco Ireland (GVA)		
CDP-40	Brigid Murphy		
CDP-41	Helen Ellis (IWEA)		
CDP-42	Helen Ellis (IWEA) (duplicate)		
CDP-43	David Byrnes (Kilkenny Airport)		
CDP-44	Tom and Mary Nolan		
	Thomastown Community Network		
CDP-45	(TCN)		
CDP-46	Southern Regional Assembly		
KK-C63-CDP18-47	Brian Coleman		

KK-C63-CDP18-48	Roger Garland
KK-C63-CDP18-49	Elva Phelan
KK-C63-CDP18-50 KIDCO (Claire McInerney Brown)	
KK-C63-CDP18-51 Galetech Energy Services	
KK-C63-CDP18-52 3 Counties Energy Agency	
KK-C63-CDP18-53	Owen Shinkwin
KK-C63-CDP18-54	Paudie O'Neill
KK-C63-CDP18-55	Department of Agriculture
KK-C63-CDP18-56 John Quane	
KK-C63-CDP18-57 Owen and Shane Phelan	

	GENERAL SUBMISSIONS						
Ref. Name/ No. Group	City/ County	Summary	CE's Opinion & Recommendation				
CDP1 Christophe r Hetzel	City	1. Submission highlights Kilkenny's unique 'boutique shopping' character but this has become weaker in recent years. Experience of High Street has not kept abreast with changing habits. Also suggests that the solution may be to create incentives for more, small specialist businesses to open up in the city centre and High Street in particular including specialist cafés, patisseries and restaurants with outdoor seating options, craft businesses, food producers with possible design studio collaborations. It is further suggested that this should be undertaken in conjunction with planting and seating to allow those visiting the city to rest and take in the sights etc. 2. Notes that the inevitable shortfall in rates relative to what could be collected from large	 A new retail strategy for the city and county will be prepared as part of the Plan. Appropriate policies to encourage a sustainable mix of uses in the City Centre, to increase city centre vitality and vibrancy, will be examined in the Plan. The issue regarding rates and associated shortfalls are outside of the remit of the Plan, however, policies in relation to supporting inward investment to the city will 				

			commercial enterprises would have to be	be addressed in the chapter on
			supplemented in other ways, however suggests	economic development and
			that the value to the city's health and	employment.
			attractiveness to national and international	
			tourists would outweigh this.	
CDP2	Charles	County	1. Submission suggests that awareness should be	1. Sustainable development, and
	Wani		raised regarding the rural community and	promoting compact growth in the
			protection of the environment and rural	interests of the vitality and
			residents. Rural construction should take place as	viability of settlements, is a
			part of the network with urban areas which will	cornerstone of the Plan. Policies
			attract tourism market. Suggests that internet	to support the development of
			connection is required for rural communities.	and roll out of broadband will be
			Electricity for rural people and transportation in	supported in the Plan. There will
			to the towns. Rural communities need health	be a chapter on Rural
			centres for emergencies. Notes that agricultural	Development in the Plan and this
			support is valuable in rural areas and this will	will address these issues in line
			increase growth in economic development.	with the Objectives for Rural
				Development as set out in the
				National Planning Framework.
CDP3	Liam	County	1. Notes that in the absence of any co-ordinated	1. The importance of extractive
	Smyth, ICF		national policy, it is very much up to individual	industries is recognised in the
			planning authorities to set their own planning	current Plan and this will
			policy for the aggregates and concrete products	continue to be acknowledged in
			industries which can lead to inconsistencies in	the Draft Plan. The current
			planning policy. The Irish Concrete Federation	County Development Plan refers

> (ICF) maintains an Environmental Code of to the ICF Code of Practice and Practice for the aggregate and concrete products industries. The ICF, in this code, have placed particular emphasis on interaction with Local and communities Authorities in raising awareness of their members' commitment to sustainable development.

Industries will be reviewed in its entirety and appropriate policies devised. 2. Noted, the Planning Authority

has implemented the provisions

of Section 261A and takes

action

where

enforcement

necessary.

this will also be included in the

Draft. The section on Extractive

2. Also notes that the Section 261A planning review process has led to a point where only fully authorised quarries should be allowed to operate, with the entirety of industry players having been reviewed and regularised or identified for closure, and states that it is the necessary first step to a sustainable industry, the second step being the required certainty of compliance with planning conditions, with enforcement proceedings taken where necessary. The ability to take enforcement proceedings against quarries have been made significantly easier with the removal of the "7 year rule" which provided shelter for unauthorised development until relatively recently.

3. The role of the ICF is noted.

3. In terms of CDP reviews the objectives of the

ICF input are to:

- a. Highlight the issues that the ICF consider should be addressed in future County Development Plans aggregate policy and development control statements and to provide insight on the issues to be addressed in same.
- b. Assess the relevant planning policy and development control measures contained in existing County Development Plans and formulate a policy statement suitable for incorporation into County Development Plans.
- 4. The ICF, state that the following points are of particular relevance:
- a. The aggregates and concrete manufacturing industry contributes significantly to the economic development of the local and national economy and provides substantial levels of rural employment currently approximately 7,000 directly with additional employment associated indirectly.
- b. The ICF considers that the planning system

4. The plan will consider the role of the aggregates in the economy in accordance with Objective 23 of the National Planning Framework, balancing that against the protection of the rural environment and heritage. Due regard will be had to the GSI Aggregate Maps.

needs to recognise the land use requirements for the industry, to determine future resource extraction areas and to protect these areas within the context of county development plans.

- c. The ICF considers the use of "broad brush" landscape character assessment inappropriate. Each area should be capable of sustaining an appropriately situated quarry.
- 5. The Federation strongly urges planning authorities to refer to and use the DECLG Quarry Planning Guidelines (2004), the EPA Environmental Management Guidelines (2006) and standard conditions of An Bord Pleánala in determining decisions on planning conditions on an ongoing basis as they remain current and notes a number of development management issues associated with the provision of a 'level playing field' for the aggregates extraction industry.
- 6. The submission suggests that a typical policy statement within the Draft CDP would contain

5. Noted, the Planning Authority has regard to all the referenced guidelines, and they will be referenced in the plan. The Plan will in turn guide Development Management and the approach to decisions.

6. The proposed wording will be considered in the making of the plan.

some (if not all) of the following;

It is recognised that the aggregates (stone, sand and gravel) and concrete products industry contribute significantly to the economic development of the County by the proper use and management of natural resources for the benefit of the community, and by the creation of employment opportunities. The Council recognises that these products are the essential building materials in our homes, farms, factories, schools and offices and that infrastructure projects of all kinds from water treatment plants to road projects to sewage works depend on a continued supply of aggregates and concrete products. The Council will, therefore, seek to safeguard valuable, unworked deposits for future extraction. The Council further recognises that the aggregates and concrete products industries have a particularly sensitive role in relation to the environment and as such any development for aggregate extraction, processing, delivery, and associated concrete production must be carried out in a manner which minimises adverse effects upon the environment and the local community.

			Preference will be given to developments where the applicants can demonstrate their commitment to good environmental management through implementation of a recognised environmental code of practice. Developers must ensure that on completion of operations that the site is left in a satisfactory state and be of benefit after-use.	
			7. Submission concludes that the Irish Concrete Federation has, since inception, put environmental and planning issues at the top of the agenda. It promotes a partnership approach with both Local Authorities, communities and Government Departments.	7. Noted
CDP4	Kathryn Reilly, Irish Heart Foundatio n	County	1. The Development Plan should be used to improve the public health of people living in Kilkenny and to ensure that children and young people are healthy and active and suggest that a specific public health objective should be integrated into the Development Plan.	1. Contents of the IHF submission are noted. The Council also note that 'Healthy Communities' are promoted through the National Planning Framework (2018) and National Policy Objective 26 of the NPF 'supports the objectives of public health policy including Healthy Ireland and the National

Physical Activity Plan, though

integrating such policies, where appropriate and at the applicable scale, with planning policy'. 2. The IHF is calling on Kilkenny County Council 2. The development plan will to place the promotion of healthy environments support high quality design and at the centre of the Development Plan. The cross will acknowledge the role it plays cutting issues identified in the Issues Paper in the creation of a healthy include "high quality design", with the environment. recognition that "High quality design in our built environment therefore has a direct impact on our perception of our surroundings and can improve our quality of life" (page 3). The IHF recommends that reference be made to four policies in the plan in this regard: the cross-government public health framework Healthy Ireland. A Framework for Improved Health and Wellbeing 2013-2025; Better Outcomes Brighter Futures. The national policy framework for children and young people 2014-2020; A Healthy Weight for Ireland: Obesity Policy and Action Plan 2016 - 2025; and the local government policy Local Area Plans - Guidelines for Planning Authorities.

3. The submission recommends that the promotion of health should be specifically mentioned in the Development Plan's vision. The IHF recommends the inclusion of an objective within the Plan to 'promote a healthy environment'.

3. The inclusion of an objective for the promotion of a healthy environment will be considered in the plan.

4. It is essential that the facilities and infrastructure to support active travel are provided in Kilkenny. Creating an environment conducive to active travel in communities which tend to be inactive could play a significant role in reducing health inequalities. Poorly accessible neighbourhoods (including lack of accessible pavements and cycling paths) can impede older people and people with disabilities in particular from being physically active. Walking and cycling are cheap and potentially accessible to all.

4. The Planning Authority is committed to active travel and the Design Manual on Urban Roads and Streets (DMURS) for design standards to promote same and ensure accessibility for all.

5. Other recommendations include pedestrian and cyclist priority zones; lower speed limits in the proximity of all schools; and the introduction of 'park and walk'/'park and stride' zones directly outside schools, all of which should be

5. These proposals will be considered in the preparation of

			considered for inclusion in the Development	the Plan.
			Plan. It is also recommended that 'no-fry zones'	
			should be introduced adjacent to schools. An	
			effective no-fry zone would be set at 1km around	
			a school (a 10-minute walk).	
			, , , , , , , , , , , , , , , , , , ,	
CDP5	Phil	County	1. Submission suggests that the existing Kilkenny	1. The rural housing policy will
	Funchion		CDP 2014-2020 fails to use objective standards in	be reviewed in line with the
			regard to rural housing. The submission suggests	Section 28 Ministerial Planning
			that Section 3.5.2.3 places people into "classes".	Guidance currently awaited as
			The submission also states that the CDP needs to	per Circular PL2/2017. The rural
			use environmental, safety and aesthetic rules and	policy will be revised in line with
			guidelines that apply objectively and equally to	economic and social need set out
			all. The submission states that in 2020-2026 Plan	in the NPF.
			should not put people into certain classes where	
			some can live where they wish and others are	
			denied the right.	
CDP6	EPA, Tara	County	1. The Environmental Protection Agency (EPA)	1. The City & County
	Higgins		submission details procedure and requirements	Development Plan will be subject
			for the County Development Plan with a	to the formal SEA process and the
			guidance document also attached. In particular	SEA and AA statements will be
			the submissions advocates incorporating national	published as part of the
			guidelines and policy in areas such as water	preparation of the Draft Plan. The
			quality, flooding, wastewater treatment,	environmental issues raised in
			biodiversity and relationship with other plans	the submissions will be

and programmes and states that the County Development Plan should take account of the key national/regional plans, programmes strategies including (but not limited to); National Planning Framework (DHPCLG), Rural Development Programme (DHPLG), National CFRAMS Programme (DHPLG), River Basin Management Plan for Ireland, National Biodiversity Plan (DCHG), Water Services Strategic Plan/Capital Investment Programme (Irish Water), Sectoral Change Climate Adaptation Strategies and Low Roadmaps - Smarter Strategic Transport/ Framework for Integrated Land Transport (DTTAS).

2. The County Development Plan should include a commitment to collaborate with Irish Water in the provision of adequate and appropriate critical service infrastructure to cater for future

3. It is suggested that the recommendations, key issues and challenges described in the most

development in the Plan area over the lifetime of

the Plan.

addressed as part of the SEA and AA and where required, objectives will be inserted into the draft plan.

- Carbon 2. The Planning Authority has Strategic initiated a process of consultation with Irish Water and are consulting on their Infrastructure priorities.
 - The State of the Environment report will be considered in the drafting of the plan as a cross cutting issue.

3, 4. Noted

			recent publication of the State of the Environment	
			Report 2016 should be considered in preparing	
			the Draft Development Plan and associated SEA.	
			4. The submission also notes that EPA SEA	
			WebGIS Search and Reporting tool and the EPA	
			WFD Applications for additional data which may	
			be useful in informing the SEA scoping for the	
			plan.	
CDP7	Ted Walsh	County	1. Submission relates specifically to lands at	1-4. As in the past, a strategic
	(on behalf		Freagh Hill (Coolatogher, Raheenroche,	approach will be taken to Wind
	of		Moanteenmore, Glencoum, Coppanagh and	Energy Development, and this
	Castledock		Tikerlevan) which are currently deemed	should inform which areas are
	rell Wind		'unsuitable' for Wind Energy Development in the	suitable or unsuitable for wind
	Group		current CDP.Submission states that cycling and	farm development. The review of
	Ltd)		walking initiatives are supported as part of a	the Wind Energy Development
			wind farm development at Freagh Hill and	Strategy will consider all these
			should be formally recognised as "Freagh Hill	issues raised. The Landscape
			Wind Farm; Local Walking Trail". Submission	Character Assessment is robust
			suggests that developers of any wind farms in	and fit for purpose. It is not
			this area should be obliged to support the local	intended to review the LCA for
			community by enhancing these and other tourism	the County in this plan review.
			initiatives during the operation of the wind farm.	The Strategy has thus far resulted
			The submission also notes the stated reasons for	in the permission of 8 windfarms
			the lands being deemed 'unsuitable', however	throughout the County,

states that same are flawed for the following reasons;

- a. Landscape Character Areas were defined 15 years ago when there were no statutory targets for renewable energy production. There is now a requirement to generate 40% of our energy requirements from renewable resources by 2020 which is unlikely to be achieved in Co. Kilkenny unless areas with adequate wind resources are utilised.
- b. Freagh Hill is the lowest hill in the area. It is substantially screened by Croghan
- c. Visibility of a relatively modest wind farm on the southwestern slopes of Freagh Hill from the protected view (no. 23) on the South Leinster Way would be reliant on substantial, permanent openings in the tree cover of the conifer plantation through which the South Leinster Way runs. Given the extent of the plantation this, the submission suggests would be impossible.
- 2. Submission highlights that wind farms at various locations have become tourist attractions and suggests that walking trails should be

containing 39 turbines with an estimated total output is in the order of 65 MW.

	1	1		
			developed within wind farms, to be linked with	
			the existing Coillte forest road network.	
			3. Submission suggests that proposals to enhance	
			the local economy through heritage and activity	
			tourism initiatives would be prepared as part of	
			any planning proposals and implementation and	
			maintenance should be guaranteed by the	
			developers throughout the lifetime of the wind	
			farm.	
			4. Submission concludes by stating that	
			constructing a relatively modest, well regulated	
			wind farm on Freagh Hill would represent a	
			highly efficient use of the local wind resource in	
			southeast County Kilkenny.	
CDP8	Transport	County	1. The TII submission sets out an overview of the	1-8. The plan will consider
	Infrastruct		Trans-European Transport Networks (TEN-T).	objectives to ensure that the
	ure Ireland		The TEN-T regulation has the objective of	carrying capacity, operational
	(TII)		ensuring safe, secure and high quality standards	efficiency, safety and investment
			for transport networks to achieve integrated and	made in national roads in
			intermodal long distance routes across Europe,	Kilkenny continue to be
			which targets a gradual development of the	safeguarded. The plan will also
			transport network with the core network as a	consider the implications of land
			priority followed by the remainder of the	use policies on the strategic
			comprehensive network (by 2050).	national road network in the area
				as a criterion in determining the
-		•		

2. The M8, M9, N25 and N29 are identified as part of the TEN-T Comprehensive Network. In addition, the N10, N24, N76, N77 and N78 all provide important regional and inter-regional connectivity within and through the Region.

future land use zoning strategy and will review the extent and location of industry, employment and other commercial type land uses to support co-ordinated and

3. Project Ireland 2040 (National Development Plan, 2018 - 2027), outlines the investment priority to ensure that the existing extensive transport networks, which have been greatly enhanced over the last two decades, are maintained to a high level to ensure quality levels of service, accessibility and connectivity to transport users. Government also includes the objective to maintain the strategic capacity and safety of the national roads network, including planning for future capacity enhancements, in National Strategic Outcome 2 of the National Planning Framework. In this regard, it is of particular importance that policies and objectives are drafted which allow the network of national roads to continue to play the intended strategic role in catering for inter-urban and inter-regional transport requirements that will serve Ireland's competitiveness economic and regional

future land use zoning strategy and will review the extent and location of industry, employment and other commercial type land uses to support co-ordinated and integrated land use patterns. A plan led approach will be promoted where less restrictive approaches are considered. The use of appropriate Area Based Transport Assessment (ABTA) or Strategic Transport Assessment (STA) will be considered when planning in areas which have an interface with the national road network.

accessibility by providing faster, more efficient and safer access to and from our major ports, airports, cities and large towns.

4. In addition, the DoECLG Spatial Planning and National Roads Guidelines also advise, Section 2.5 refers, that development plans should make it clear that the policy of the planning authority will be to avoid the creation of additional access points from new development or the generation of increased traffic from existing accesses to national roads to which speed limits greater than 50kph apply. There is also, therefore, a requirement to co-ordinate proposed zoning designations and/or access strategies in the Development Plan and settlement plans with speed limits on national roads when included in the Draft Plan.

5. It is stated that lands should only be developed at interchanges or major junctions where there is a capacity in the road network and access to suitable transport alternatives.

6. It is the TII's opinion that the Council should give consideration to undertaking appropriate

Area Based Transport Assessment (ABTA) or Strategic Transport Assessment (STA) to support the preparation of the Draft County Development Plan, particularly, in relation to areas of planned development which have an interface with the national road network.

- 7. Submission notes the following schemes are included as a schemes to be progressed through pre-appraisal and early planning in the National Development Plan, 2018 2027;
- ➤ N24 Waterford to Cahir/Cahir to Limerick Junction,
- ➤ N25 Waterford to Glenmore.
- 8. Submission states that the Council may also consider it appropriate to identify any local improvements to national roads planned by the Council over the term of the Development Plan that may be incorporated into the adopted plan. The Authority advises that while any additional improvements relating to national roads identified at a local level should be done so in consultation with and subject to the agreement of Tll, the Council will be aware that Tll may not be

responsible for the funding of any such schemes or improvements.(N29) 9. Policies and objectives for road 9. The TII requests the inclusion of policies and schemes and the protection of objectives in the Development Plan that provide schemes from adverse for the following: development will be considered. a. objectives providing for development of the relevant national road schemes, b. a policy to protect routes of national road schemes free from adverse development that may compromise the development of route options or the construction of preferred routes, or add to the overall costs associated with proposed schemes. 10. Road Safety will be addressed 10. The design of development proposals must during the planning application address the functionality and safety of the road stage but requirements for same needs. Two processes specifically address these will be considered in the plan. design concerns: Road Safety Impact Assessment (RSIA) and Road Safety Audit (RSA). 11. The TII advise that Section 2.8 of the DoECLG 11. The requirement for a forward Spatial Planning and National Roads Guidelines planning approach to the indicates the requirement for a forward planning provision of off-line motorway approach to the provision of off-line motorway service areas at national road

			service areas at national road junctions and also	junctions will be considered.
			addresses road side service facilities on non-	
			motorway national roads and their junctions.	
			Comments, above, in relation to development at	
			national road junctions may also be pertinent in	
			the case of such development proposals. The TII	
			also state that the Council will be aware that the	
			Authority has issued the Tll Policy on Service	
			Areas (August, 2014). Section 1.4 of the Policy	
			outlines the roles of the Authority and planning	
			authorities in relation to the provision of service	
			areas and the TII would welcome the provisions	
			of the Tll Service Area Policy (2014) and the	
			DoECLG Guidelines reflected in the Draft County	
			Development Plan.	
			12. The TII would welcome the provisions of the	
			Tll Policy and the DoECLG Guidelines on	
			Signage incorporated into the new Development	12. Guidelines on signage and
			Plan. The Council is also requested to refer to the	Noise Regulations will be
			requirements of S.I. No. 140 of 2006	incorporated into the plan.
			Environmental Noise Regulations in the Draft	
			Plan.	
CDP9	Pat Boyd	City	1. Suggests that there are access issues to the	1. The County Development Plan

		Linear Park/ Canal and Lacken Walk, Kilkenny's	will support additional
		only vehicle free public Amenity. Car access from	recreational links/access in
		the canal is very limited and cars regularly park	general, and the proposals will be
		illegally on the canal, the ring road and on River	considered in the plan making
		Side Drive. Submission suggests that the old	process.
		suspension Bridge in the Linear Park be	(see also P11, P 20)
		reinstated as a new pedestrian/ cycle access link	
		to the Northern Environs at the Bleach Rd which	
		would take pressure off the other access points to	
		the Linear Park Amenity.	
CDP10	Kilkenny	Population	
	Chamber	1. Submission notes that despite planned targets	1. Kilkenny city exceeded its
	of	population figures of 105,000 by 2016 for	population target of 25800 in
	Commerce	Kilkenny referenced in the South East Regional	2016. The County Development
		Planning Guidelines, Kilkenny has fallen short of	Plan will contain a Core Strategy
		this figure with just 99,232 persons living in the	which will contain zoning
		County in 2016 Census and notes the parameters	allocation for residential
		for achieving critical mass a Hub Town.	development across the County
		The Chamber welcomes the development of	including Kilkenny City and
		residential units at the Western Environs and at	towns and villages which are
		Loughmacask and the associated supporting	identified in the Settlement
		infrastructure of schools and transport links in	Strategy. The quantity of land
		the Western Environs.	zoned will depend on population
			target allocated to Kilkenny City
		2. Aging demographic and the work already	and County in the NPF and the

Regional Spatial and Economic taken place to create an Age Friendly City should be extended to facilitate age friendly housing Strategy (RSES). complexes in the centre of the community to allow older inhabitants to enjoy the benefits of 2. The Planning Authority proximity to the City. supports an age friendly development strategy and has adopted the Kilkenny Age Friendly Strategy 2017-2022. The location of housing central to a 10 minute walkable city is a priority and sequential development will be promoted from the centre outwards, thus placing more housing proximate to the city centre and other amenities. 3. Development Plan should also make provision 3. The provision of light for assisting the development of serviced technology and industrial sites industrial and light technology campuses around for FDI will be considered in the population hubs to attract high quality jobs to the plan. The Abbey Quarter already City and County with appropriate staff at local provides significant opportunities level to attract FDI and start up companies. in this regard, but other sites will also be considered. **Economic Development** (4-9) A Retail Assessment will be 4. Despite many businesses surviving the recent

recession there has been a drop in footfall numbers and turnover in the past 18 months which is impacting many local businesses negatively. Suggests a joint retail strategy for the South East Region to ensure the viability of the city and county and to avoid outflows from Kilkenny and maintain inflows. 5. Isochrones should be used to determine primary, secondary and tertiary hinterland would be a more preferable for the preparation of a retail strategy rather than county boundaries. 6. Internet spending must form part of the formulaic calculations of potential spends and suggests that having regard to the shopping trends of the region it would be beneficial to assess the retail movements of shoppers annually through the duration of the plan period and to install street footfall counting systems to monitor trends as well as seeking anonymous turnover and transaction data trends from retailers. 7. Desirable magnet brands are seeking larger footprints than what is currently available. Current vacant floorspace in the City being small in scale and desirable small scale independent and niche retailers should be incentivised to take

undertaken to set our strategic guidance on the appropriate location and scale of retail developments and the study may identify opportunity sites. The Planning Authority supports a joint retail strategy for the sub region, including the Waterford MASP area, which includes the North Quays Strategic Development Zone (SDZ). Kilkenny Planning Authority is committed to protecting and enhancing the unique retail offering of Kilkenny. A workshop is being held with the retailers to input into a brief for the retail study. Although a Business Development Bureau is not a matter for the plan, the Local Economic Office (LEO) already

provides business development

assistance and ideas will be

referred to LEO for their

these spaces. Suggests that the SDZ at the North consideration. Quays in Waterford will likely stem the outflow from Waterford which will stem outflows which Kilkenny currently benefits from. Suggests that the plan should protect the uniqueness of Kilkenny's independent and craft retail offering. 8. The Chamber of Commerce does not encourage further convenience retail development or any development of significant size outside the three defined areas of sequential planning identified in the current plan as City Centre, Abbey Quarter Site and MacDonagh Junction. 9. Suggest that consideration should be given to the appointment of a City Business Liaison Manager with responsibility to co-ordinate the business of the main streets whose role could incorporate assisting the governance of planning permissions, improvement of communication and the overall marketing and attractiveness of the City as a destination. **Transport and Mobility** 10. Suggests the creation of an East-West 10-12. The draft plan will be motorway with Kilkenny as a central spur on this informed by the Mobility road network to give Kilkenny an advantage for Management Plan (MMP) which

prospective industrial and business campuses.

11. Acknowledges that Kilkenny's position on the national rail network is vital and welcomes the requirement for expansion of the passenger services as a result of the anticipated North Quays Development in Waterford.

12. The Chamber would also welcome the provision of a dedicated bus station with services for commuters.

Access to and from the city, parking and a modal shift would be considered in the plan. The objectives of the MMP will be included in the CDP. East West commuting is dealt with at regional level by providing upgrades to N24, N25 and R693 via Freshford to the M8.

is currently being undertaken.

Social Community and Cultural Development

13. The Chamber supports plans for the targeted TUSE campus in the city and consideration should be given to the supports required to deliver this.

13. The Plan will support the development of a Multi Campus Technological University for the South East (TUSE) and accompanying infrastructure requirements.

Tourism

14. The Chamber states that the creation of the Medieval Mile Pass in recent years has enabled visitors to access local tourist attractions with one simple entry ticket and has generated more than 3,750 visitors to date. The increasing demand for

14. The Plan will include for objectives to support and enhance the existing tourism product and will align with the Kilkenny Tourism Statement of Strategy and Work programme 2017 -2022.

		the pass needs to be supported as part of the Plan	
		and incorporated on all marketing initiatives for	
		the marketing of the tourism attractions in the	
		City.	
CDP11	Marion	1. This submission seeks that an objective be	1. The County Development Plan
	Battle	included to reinstate the Talbots Inch Suspension	will support additional
		Bridge built in 1905, linking Talbots Inch Village	recreational links/access in
		across the River Nore to the Woollen Mills.	general, and this objective will be
			examined in this context. (See
			also CDP9, & 20),
CDP12	Anthony	1. Lower Density Housing	
	Dunne	More land is required to provide a certain	1. The County Development Plan
		amount of low density housing similar to the	will contain a Core Strategy
		type permitted at Oldtown, Kells Road. There are	which will contain zoning
		villages and settlements around major centres of	allocation for residential
		population which have the potential to absorb	development across the County
		limited low density housing. Many villages have	including Kilkenny City and
		inadequate waste water infrastructure and have	towns and villages which are
		been deemed unsuitable for housing. Submission	identified in the Settlement
		suggests that these areas, with basic	Strategy. The Core Strategy will
		infrastructure such as pubs, school, churches, that	follow from the Regional Spatial
		are capable of providing for low density housing.	and Economic Strategy
			population allocations. The
			quantity of land zoned will

			depend on these population
			allocations.
		2. Housing/Settlement Strategy	
		Submission suggests that the settlement hierarchy	2. The plan will support the
		should be extended to include smaller	services sites objective in the
		settlements/settlement nodes with basic	National Planning Framework
		infrastructure and which are serviced by school	and will consider infrastructure
		buses/ring-a-link and suggests that private	availability in such designations.
		individual WWTP would serve such	
		development.	
CDP13	Alex	1. Maximising Public Transport Use must be	1. The current plan makes
	Wilsdon	addressed to address the influence of the greater	provision for sequential
	Jnr	Dublin Area on urban centres around which has	development with key strategic
		created commuter towns with little daytime	areas identified for employment
		economic activity. Concerns that these towns are	and commercial development,
		becoming dormitory towns for Dublin and this is	such as the Abbey Quarter,
		threatening the viability of those town centres etc.	MacDonagh junction and the
		While Kilkenny is not yet a victim of this pattern	former Mart Site. A sequential
		any improvements in the rail connectivity to	approach will have to be taken in
		Dublin create this issue. The submission suggests	the plan to development in
		that, the plan should aim to promote the railway	general including employment
		as a way to bring workers into Kilkenny rather	and residential use.
		than facilitate commuters living in Kilkenny and	
		working in Dublin. This can best be done by	

		ensuring that quality employment facilities are	
		located in the immediate vicinity of the railway	
		station.	
		2. The submission further states that the Council	2. Comment Noted
		observe the provisions of Appendix 3 of the	
		NPF2040 as it relates to a Tiered Approach to	
		Land Zoning, which will necessitate the un-	
		zoning of lands that do not fit the criteria laid out	
		in the above document.	
CDP14	Liz Nolan	Urban and Architectural Design	
		1. Submission suggests that the CDP should	1-2. A Streetscape and signage
		include a streetscape policy or guideline, to	Policy will be considered by the
		ensure that the 'Kilkenny Medieval Brand' is not	plan, the documents referred to
		undermined by generic brand names and shoddy	will be considered and the draft
		signage. Suggests introducing a weighting criteria	plan will have regard to the
		model to better support enterprises that reflect	issues raised. Although a
		local culture and heritage with the objective of	Business Development Bureau is
		enhancing the 'soft power' of Kilkenny City such	not a matter for the plan, the
		as Trail Kilkenny, Taste Kilkenny.	Local Economic Office (LEO)
		2. The Council should consider initiatives such as	already provides business
		'Dublin's Business Improvement District' or	development assistance and ideas
		Westport and explore developing a Kilkenny	will be referred to LEO for their
		Business bureau, where the aim would be to	consideration.
		improve the image of the city not just for tourists	
		but for those who live and work in the city also.	3. The economic policy of the

			3. Submission suggests that 3 units are showcased	Council strives to make Kilkenny
			reflecting different use, style and size and further	the most attractive and
			suggests that a connection is made with 'Irish	advantageous location to do
			Architecture Foundation' and participate in	business.
			'open House' initiatives with guest speakers and	45. The Council operates its
			local influencers raising awareness on how units	Consult.kilkenny.ie portal as one
			can be attractive living spaces.	means of consulting with the
			4. Also connect with Design Craft Council of	public. The Council continuously
			Ireland for design ideas.	seeks to improve its consultation
			5. Consider 'Culture Connects' ethos as a means	processes. (See section 2.2.3 of
			of consulting locals.	this report.)
			6. Explore what factors contribute to Kilkenny	6. The economic analysis will
			having had among the lowest employment	explore this issue with a view to
			growth versus other regional counties and	promoting employment growth
			identify key deterrents for inward investment.	through the Plan.
CDP15	Vincent	County	1. Submission states that following a community	1. The proposed community
	Dempsey		consultation in Kells it was agreed that the	"Development Plan" for Kells is a
	(Sec,		community would prepare and submit a	local initiative supported by the
	KREE)		development plan for Kells. A draft plan is now	community section of Kilkenny
			being circulated and once response has been	County Council. Such plans are
			garnered, the submission suggests that the	encouraged and policy support

			community will liaise with officials to amend the will be provided in the draft					
			presentational structure to conform with the	development plan.				
			requisite format.					
CDP16	Richard	County	1. Area around Tullaghought is protected in the 1-3. A strategic approach will be					
	Walsh		current Wind Energy Development Strategy and I	taken to Wind Energy				
			would ask for this protection to remain in place in	Development and this should				
			the new Development Plan. The area is rich in	inform which areas are suitable				
			heritage and has tourism potential, the Lingaun	or unsuitable for wind farm				
			Valley Tourism Group aims to promote tourism	development. The review of the				
			in the area.	Wind Energy Development				
			2. The construction and maintenance of wind	Strategy will consider all these				
			turbines and substation together with the access issues raised.					
			roads would have negative implications for the					
			area.					
			3. Wind power is not the most viable option to					
			replace fossil fuels in electricity generation but if					
			considered essential turbines should be in remote					
			uninhabited areas or preferably offshore in one or					
			two blocks.					
CDP17	Thomasto	County	Submission proposes the following:	1-2. The Thomastown Local Area				
	wn		1. The development of a waterside boathouse	Plan is the more appropriate				
	Paddlers		for TPCC, which could also be used as a HQ	framework for addressing these				
			during any river related accidents.	issues. These issues will be				
			2. Improved access to the River Nore for TPCC	considered in the current LAP				
			including steps and ramp, which could also be	review process.				

			used by emergency personnel to access the river quickly and safely. (Presently none in Thomastown)	
CDP18	Mary Quigley	County	1. Mount Juliet is recognised as a high quality tourism and sporting resource. Any further residential development on the estate would threaten the sensitive nature of the woodlands, the landscape, heritage and environmental attributes of the estate and should not be considered or incorporated into the Plan.	1. Mount Juliet has a separate section in the existing county Development Plan. A recent planning application, 17/660 for 12 additional units was granted in accordance with the development plan policies and objectives. This application is currently under appeal to An Bord Pleanála. There are no proposals at present to increase the number of units on the estate over and above that provided for in the current development plan.
CDP19	Denis & Maura O'Leary	City	1. Submission seeks inclusion of the provision of parking facilities in Kilkenny City for Motor homes. Overnight parking provision for motor homes which has no camping component is an entirely different concept to the traditional camping site. Portumna in Galway is a good example. There is now a growing capacity for	1. This is a by-law issue for the control of vehicle parking. It is not necessarily a development plan issue. There are private camping facilities within the county.

			motor homes to visit Ireland and we should be responding in a positive way by providing the	
			dedicated facilities.	
CDP20	Cllr.	City	1. This submission seeks that an objective be	1. The County Development Plan
	Patrick		included to reinstate the Talbots Inch Suspension	will support additional
	McKee		Bridge built in 1905, linking Talbots Inch Village	recreational links/access in
			across the River Nore to the Woollen Mills.	general, and this objective will be
				examined in this context. (Also
				see CDP9,& P11)
CDP21	Conor	City	1. Train station could be a transport hub, so buses	1. This issue should be
	Walsh		can be excluded from city streets which would	considered in the context of the
			improve the air and noise emission quality as	Mobility Management Plan,
			buses cause most of the blockages on John St.,	which is being reviewed at
			Rose Inn St. and Patrick St. Bus stops could be	present. The plan provide for
			installed on the ring road close to the	tourist busses and bus services
			roundabouts, which could be used by an electric	for the town.
			city bus service plus all other buses.	
			2. One way traffic system should be implemented	2. This issue should be
			on John St., Rose Inn St., and High St, with two	considered in the context of the
			way traffic on Parliament St and Bateman Quay.	Mobility Management Plan,
			Roundabout should be installed at the Parade,	which is being reviewed at
			with big on-street level pedestrian crossings set	present.
			back from the roundabout this will help reduce	
			traffic speed and would lead to a cleaner, nicer	

			ret	tail experience in the city centre.	
			Va Cir inc pu res Ga	Current incentive schemes for the City such as acant premises incentive scheme and Living ty initiative do not work, and do nothing to crease foot fall. A City Night Mayor should be at in place as a person to liaise between sidents, night time business owners and the ardaí, this could tie in with the purple flag for a fe socialising space.	3. Appropriate policies to encourage a sustainable mix of uses in the City Centre, to increase city centre vitality and vibrancy, will be examined in the Plan. The additional governance proposals are not development plan issues.
CDP22	ART	County	1.	The Plan should be cognisant of the	1. The Wind Energy Strategy will
	Generation			decarbonisation of the electricity system and	be reviewed and will make
	Ltd. (Corm			contain policies and objectives to allow the	provision for updated
	ac			renewable energy sector to contribute to	perspectives and policies as per
	O'Sullivan			Ireland meeting its targets in relation to the	national and Regional guidance,
)			reduction of greenhouse gas emissions.	contained in the NPF and RSES.
					2-4. A strategic approach will be
			2.	The Plan should encourage renewable energy	taken to Wind Energy
				generation in rural areas and planning	Development, and this should
				policies should recognise that wind turbines	inform which areas are suitable
				are a legitimate and positive element in a	or unsuitable for wind farm
				manmade landscape.	development. The review of the
			3.	The encouragement of renewable energy	Wind Energy Development
				generation by groups of landowners is a form	Strategy will consider all these

 · · · · · · · · · · · · · · · · · · ·			
		of rural diversification that can help increase	issues raised.
		farm incomes. In some cases, wind farms have	
		supported and tied-in with walking/cycling	
		tracks, thus strengthening local tourism and	
		recreational amenities.	
	4.	Assessments can ensure that the Plan can	
		tailor its policies on renewable energy while	
		protecting the landscape's amenity and	
		ecology.	
	5.	The Plan can create strategic zones by	5. The creation of strategic zones
		combining external agencies' assets and	will be examined in the context of
		interests in one area, especially where they	the Regional spatial and
		overlap with national roads and areas with	Economic Strategy.
		high potential for renewable energy. This	
		could take the form of an enterprise zone and	
		could be used for example to attract data	
		centres. Clean and green energy is now a	
		primary enabler for foreign direct investment	6. Policies in the Development
		(FDI).	Plan seek to encourage the
	6.	Agencies should be encouraged to use their	sustainable development of
		resources and land to also generate renewable	renewable energy generally.
		energy.	7. The review of the Wind Energy
			Strategy will include a review of
	7.	Council policy to date has been successful in	all the current parameters and
		developing a number of wind farms, however	specific policies.
 •			

			 the 'preferred areas' are now mainly optimised as regards their potential capacity and constraints. The main constraints are grid capacity. Therefore ART Generation suggests; an assessment to re-designate and extend a select number of areas from 'open for consideration' to 'preferred'. assessment of additional areas as 'open for consideration'. Removal of the 5 turbine and 5 MW thresholds in areas designated 'open for consideration'. Expand the areas designated 'Open for Consideration' and 'Preferred'. 	
CDP23	Fran Coogan, Glendine Heights Residents Associatio n	City	1. This submission seeks that an objective be included to reinstate the Talbots Inch Suspension Bridge built in 1905, linking the Bleach Road across the River Nore. If the reinstatement of this particular bridge at this location proves to not be viable, an objective should be included to reserve an alternative location for such a crossing, and associated rights of way from the Bleach Road, near this point.	1. The County Development Plan will support additional recreational links/access in general, and this objective will be examined in this context. (Also see submissions P9, P11 and P20)

CDP24	Caiseal	County	1. This submission aims to safeguard the	1. A strategic approach will be
	Conservati		Knockroe Passage Tomb from the threat of wind	taken to Wind Energy
	on		turbines which could interfere with the visual	Development, and this should
	Committee		aspect of the Passage Tomb. Two applications for	inform which areas are suitable
			wind turbine developments which were planned	or unsuitable for wind farm
			overlooking the Passage Tomb from across the	development. The review of the
			border in County Tipperary were refused. The	Wind Energy Development
			submission states that if permitted, they would	Strategy will consider all these
			have interfered with the evening winter solstice	issues raised.
			at Knockroe, and that it was a great benefit that	
			the adjoining area of Co. Kilkenny is protected	
			from wind turbines in the present county Plan	
			and the submission hopes that this will continue	
			to be the case in the new Plan.	
CDP25	Cllr. Pat	County	1. This submission seeks that "Favourite	1. The rural housing policy will
	Dunphy		Nephew/Niece Status" be considered as	be reviewed in line with the
			qualifying under a Rural Generated Housing	Section 28 Ministerial Planning
			need in the Rural Settlement Strategy.	Guidance and the NPF, which
				provides for social and economic
				need to live in a rural area.
CDP26	Roadstone	County	1. This submission seeks the inclusion of a	1. The importance of extractive
	Limited		number of policies in relation to the importance	industries is recognised in the
	(SLR		of the extractive industries and the need to	current Plan and this will
	Consulting		protect the operations of working quarries and	continue to be acknowledged in

)	proven aggregate resources, as follows:	the Draft Plan. The current
		a. Incorporate reference to the ICF's	County Development Plan refers
		archaeological code of practice.	to the ICF Code of Practice and
		b. Reference to the important role of the	this will also be included in the
		extractive industry in providing the	Draft. The section on Extractive
		construction materials for the delivery of	Industries will be reviewed in its
		infrastructure, housing and other social and	entirety and appropriate policies
		economic benefits.	devised.
		c. The importance of avoiding the sterilisation of	
		important aggregate/mineral reserves by	
		inappropriate development in or adjacent to	
		the relevant sites.	
		d. The potential for quarries and pits to deliver	
		environmental benefits in the form of habitat	
		creation and increased biodiversity.	
		e. Securing of long-term future supply of	
		aggregates and value-added products	
		including concrete products, blacktop etc.	
CDP27	Mary Both	• This submission raises a number of questions	1-2. The extent of settlements are
	Brennan,	to be considered for the Draft Plan as follows:	already contained by the Plan
	An Taisce	1. Population	boundaries. The Plan will accord
		• Should city and town limits be designated to	with the Objectives of the
		contain sprawl and encourage more compact	National Planning Framework
		settlements and active transport?	which supports compact

• Should we provide more communal green space with allotments in compact settlements so that a sense of community can be better developed?

2. Housing/Settlement Strategy

- Should we build over surface carparks in Kilkenny city in order to bring about densification of dwellings?
- Would it be feasible to require all new buildings and renovations to achieve higher energy standards such as NZEB (near zero energy building)?
- How can low residential use be addressed so that living centres can be achieved in the city and towns?
- Can incentives be improved to encourage micro-generation of renewable energy on individual buildings?
- Can we provide charging points for electric vehicles with all buildings?

3. Economic Development and Employment

• How can we build on Kilkenny's existing reputation and skills for agribusiness, design,

settlement and a modal shift towards more sustainable commuting/travel patterns. The Plan will promote the principles of sustainable travel and compact growth. Policies will be included about for the provision of recreational facilities, and the issue of allotments will be considered. Methods of increasing density, and promoting infill development in the City and urban centres will be examined. Policies for energy standards and renewable energy will also be included.

3. The promotion of Kilkenny as a centre for Agribusiness, design, craft and information technology is a priority that underlies all council activities.

crafts and information technology?

• What courses in an outreach third level educational facility would best contribute to economic development and employment?

4. Rural Development

- What role can the Development Plan play in ensuring that agricultural production is sustainable and thus avoid carbon emissions that will lead to massive EU fines?
- Can existing legislation be better enforced so that agricultural practice does not pollute water, poison pollinators or cause loss of biodiversity?
- How can transition to less intensive agriculture, organic farming, and humane food production systems be aided?

5. Transport and Mobility

- How can walking routes and cycling routes be made safer and more attractive in the city, towns and villages so that citizens, including children can walk from housing schemes to schools, shops, churches and other services?
- What measures are necessary to provide a park and ride facility (electric) in Kilkenny?

- 4. There will be a chapter on Rural Development in the Plan and this will address climate change, as one of the crosscutting issues, amongst other issues. Operational farming practices are generally outside the scope of planning and are governed by environmental and agricultural regulations.
- 5. Mobility issues for the city will be considered in the mobility management plan which is under review. Policies and methods of promoting smarter travel throughout the County will be comprehensively addressed in the Plan. The feasibility of park and ride had been previously

• How can the use of public transport be examined by Kilkenny city. encouraged and are our transport systems sufficiently joined-up? 6. Climate change is one of the 6. Environment and Climate Change cross-cutting issues of the Plan, and will inform the development • What measures can be implemented to reduce carbon emissions in transport and housing? of policies in relation to every sector. The protection of wildlife, • How can the Development Plan promote both in designated and nonincreased use of solar power, wind energy and designated areas, will be anaerobic of digestion slurry? addressed in the Heritage • Can educational measures be facilitated to bring chapter. about a change in lifestyle in the general public necessary for adapting to climate change? • Can we plan to protect wildlife outside of designated areas in the rivers, the hedges, the fields? 7. A temporary coach parking 7. Tourism area will be provided at the • Where should coach parks be provided in order Abbey Quarter while to get coaches off the roads (e.g. Castle Road) and development proposals are being distribute tourists around Kilkenny City?

formatted. This will help to ease

the pressure on the Castle Road.

• Why not provide parking for coaches at the

periphery of the City, with transfer to the centre

by electric bus?

8. Urban and Architectural Design

- Why is our planning system failing to protect traditional shop fronts or achieve good quality design on new ones?
- Are our public spaces designed to be safe for children and for people with disabilities?
- Can we design our city, towns and villages to provide safe connectivity for pedestrians and children to walk to facilities?
- Is there a need for a city architect to avoid ugly engineered designs for public spaces and structures such as bridges?

9. Infrastructure

- How can we better implement existing legislation to protect the quality of our rivers and groundwaters from agricultural runoff, forestry impacts, sewage and septic tank effluents?
- Can we encourage anaerobic digestion of slurry to protect rivers?
- How can the Development plan encourage conservation of resources, prevention of waste,

- 8. The existing county and City Plans contain a suite of policies relating to shop fronts, conservation and heritage. These policies will be examined as part of the review process and where necessary, will be strengthened and improved. All public space once designed to part M compliant standards, will be passively supervised and well lit. A high quality design is a requirement for all private and public with the intention of achieving the most sustainable design outcome.
- 9. Policies for the protection of the environment will be included. Also the Plan will be subject to Strategic Environmental Assessment and Appropriate Assessment. Climate change is one of the cross-cutting issues of the Plan, and will inform the

and promote a circular economy in businesses located in the County?

• What measures are necessary to encourage local generation of electricity and achieve a joined-up renewable energy strategy?

development of policies in relation to every sector.

10. Social, Community and Cultural Development

• What measures could achieve a more distributive economic model that can help ameliorate social injustice, address the challenges of homelessness and low pay, and allow people the space for better education and participation in community and cultural activities?

10. Social inclusion is one of the cross cutting issues of the Plan, and will inform the development of policies in relation to every sector.

11. Landscape, Heritage and Green Infrastructure

How can the Development Plan encourage better hedgerow maintenance in rural areas i.e. planting of native species instead of walls and fences, protection of wildflowers on banks, layered mowing of verges?

• How can green infrastructure (system of trees, parks, gardens and wild areas) be better integrated into the planning of towns and

11. It is current practice to minimise hedgerow displacement in planning applications in rural areas. Native specimens are required to be planted where hedgerows replacement is deemed necessary. The promotion and establishment of

			villages?	green infrastructure is now an
			• Can we find a way to incorporate wild areas in	integral part of the plan.
			housing estate parks that provide havens for	
			insects, birds and small mammals?	
CDP28	Liam	County	1. This submission relates to Kilmacow, and	1. The current Development Plan
	Fennelly		requests that the current planning	framework for Kilmacow will be
			framework and zoning map be retained as the	reviewed, and an appropriate
			reference document for the proper planning and	framework will be devised in
			sustainable development in respect of Kilmacow	accordance with the County's
			Village, based on the effectiveness of the policies	settlement hierarchy, taking the
			in place to date.	issues as raised into
				consideration.
CDP29	Leslie	County	1. This submission supports renewable energy	1. A strategic approach will be
	Ward		generation, in particular wind farm development,	taken to Wind Energy
			as a form of rural diversification and seeks the	Development, and this should
			extension of the areas designated as suitable for	inform which areas are suitable
			wind energy development, based on criteria	or unsuitable for wind farm
			including:	development. The review of the
			a. Upland areas of marginal agricultural	Wind Energy Development
			lands and/or commercial forestry.	Strategy will consider all these
			b. Close proximity to an electrical connection	issues raised.
			(within 5km) that has capacity to	
			accommodate a wind farm.	
			c. Good separation distances between houses	
			and turbines.	

			d. Located outside of areas of high amenity	
			or ecological value	
CDP30	Elaine	County	The submission relates to renewable energy	
	Khan		and seeks that the Plan review includes:	
	(Coillte)		1. A reassessment of current wind strategy area	1 - 2. A strategic approach will be
			designations, as current criteria was put in place	taken to Wind Energy
			some years ago, when considering technology	Development, and this will
			that has been outdated. This review to include a	inform which areas are suitable
			possible change in designation from Open for	or unsuitable for wind farm
			consideration to Preferred or Strategically	development. The review of the
			Suitable Areas	Wind Energy Development
			2. Removal of the current 5MW upper limit that	Strategy will consider all these
			applies to Open for Consideration areas	issues raised.
			3. Positive support for the development of	3. The Renewable Energy
			renewable energy projects in Kilkenny where	Strategy, which includes Wind
			appropriately located	energy) will be reviewed and will
				make provision for updated
				perspectives and policies as per
				national and regional guidance,
			4. An examination of Integrated Constructed	contained in the NPF and RSES.
			Wetlands as an environmentally friendly and cost	4. Irish Water are responsible for
			effective solution to treat waste water, as current	the maintenance and operation of
			situation of 400 waste water treatment facilities	waste water treatment facilities,
			with no license and no monitoring must be	and the EPA are responsible for
			addressed. Certain Coillte lands can provide for	the monitoring of such facilities.

			5. Coillte develop Wind Farm Community Benefit Schemes that provide a positive experience from a local development perspective.	The Plan will examine the use of integrated constructed wetlands as a wastewater treatment option. 5. The review of the Wind Energy Development Strategy will include consideration of such schemes.
CDP31	Irish Water	County	 This submission includes a summary of IW projects in the Capital Investment Plan and a high level assessment of the water services supply and treatment infrastructure in the main settlements. The submission includes a suite of suggested policies and objectives and seeks that a number of them be included in the CDP in relation to protecting IW assets and the environment. At a minimum, IW seek the inclusion of the following policies: To support sustainable water and wastewater infrastructure To work closely with IW to identify and facilitate the timely delivery of the water services required to realise the development objectives of the Plan. 	1) The information contained in the submission is noted and will be included as relevant, in the Strategic Environmental Assessment and Appropriate Assessments of the Plan. 2) The Plan will include a chapter on Infrastructure which will set out policies and objectives in relation to water and wastewater infrastructure, including drainage. All the suggested policies and objectives will be reviewed and incorporated as relevant.

CDP32	Michael Morris	City	1. Submission makes reference to a number of projects which have been dealt with in accordance with statutory processes which Mr. Morris is unhappy with. He mentions several significant historic planning decisions.	1. The St. Francis bridge was approved by An Bord Pleanála and was implemented accordingly by a democratic decision of the elected members. Other decisions would have gone through the planning process with decisions issued by the Council or An Bord Pleanála.
			2. Suggest that measurements of nitrous oxide emissions in Kilkenny urban area, park and ride scheme for city to reduce congestion. Locate modernistic office blocks in out of town business parks and no high rise office blocks for inner Kilkenny.	2. Air quality measurements are undertaken by the EPA in Kilkenny. Building heights etc will be considered in the Development Standards for the City. The Abbey Quarter Masterplan and Design Guidance has been adopted by the Council following public consultation and will be implemented accordingly.

CDP33	Milo	1. Requests protection from Wind turbines for the	1. A strategic approach will be
	Power	Knockroe, Windgap and Tullahought in the	taken to Wind Energy
	(Suir	County Wind Energy Development Strategy.	Development, and this will
	Valley		inform which areas are suitable or
	Environme		unsuitable for wind farm
	ntal)		development. The review of the
			Wind Energy Development
			Strategy will consider all these
			issues raised.
CDP34	Kilkenny	1. Consider and make provision to include in the	1. The outputs from the Nore
	Leader	Development Plan the outputs from Nore vision	Valley Plan and the 11 Big Issues
	Partnershi	consultations culminating in the 11 Big	(headings) will be considered in
	p	Issues(headings), being:	the making of the Development
		Population – make towns more attractive to	plan. Many of the issues raised
		live in and incentivise people to live in towns	are based on submissions
		Reconnect to the river – support trails along	received to the Nore vision
		the river, clear overgrowth and connect to	process and will need further
		Coilte forestry walks, increase amenity areas.	investigation before they can be
		Economic development – promote agriculture	considered in official
		and food production whilst protecting water	Development Plan Policy. The
		quality	issues will be considered in the
		Rural development - Promote a more natural	individual sections of the plan.
		environment re-open Walk Scheme and	
		improve the GLAS Scheme to support agri-	

tourism **Transportation and mobility** - If green and blue ways are developed, can they also encourage walking and cycling between villages, work, school etc **Environment and Climate Change - there is** recognition of the importance of the planning system taking account of the risk to people, property, the economy and environment. **Tourism -** untapped tourism potential associated with the three major rivers flowing through the County, being the rivers Barrow, Nore and Suir. **Infrastructure** – Water and Wastewater: measures that can be taken to clean water Renewable energy, small hydro power generators for communities in the river catchment Social, community and cultural development - Nore to be made navigable to small boats again, social housing to be built close to the river for amenity use, development of watersports, develop swimming area for Kilkenny city, ,make walkways wheelchair

			 Landscape Heritage and Green Infrastructure – limit light pollution on river, steps to recover floodplain along the river, eradicate invasive species, heritage plan for catchment, bridge names etc., How can we encourage the use of green infrastructure approaches (e.g. tree planting) to provide solutions in relation to water management and the need to adapt to the predicted impacts of climate change?". Create clear access to walk and fish the River 	
CDP35	DAU	City	1. The Plan should include for all conventions, EU	1. All legislation, conventions,
	Departme	and	Directives and Department Circulars.	circulars and conventions will be
	nt of	County		considered and the plan will be
	Culture,			subject to Appropriate
	Heritage			Assessment, Strategic
	and the			Environmental Assessment and
	Gaeltacht			Strategic Flood Risk Assessment.
			2. The Plan should include a Natural Heritage	2. All designations will be
			Section with all designations and sites as	included and updated.
			amended, accompanied by the relevant policies	
			and objectives for their protection.	
			3. The plan should mention and provide for all	

		protected species and the habitats. Also provide	3. The Plan will contain policies
		for biodiversity and habitat, including Rivers and	and objectives for the protection
		Wetlands.	of habitats of protected species.
		4. Consider the impact of alien species, roads	4. Policies for Water and
		development, water abstraction and wastewater	Wastewater will be included as
		discharge, amenity area development etc.	well as policies to protect the
			Environment from all
			developments that may have a
			negative impact thereon.
			5. A policy for pollinators and
		5. Consider a policy for pollinators	their habitats will be included for
			consideration in the draft plan.
CDP36	Matthew	1. Phase 2 land has been zoned and provided for	1. The City and County
	McRedmo	in the City and Environs Development Plan 2014-	Development Plan will set out
	nd on	2020 and additional land is now required for the	the requirements for residential
	behalf of	long term housing and development needs of the	development. The Core Strategy
	Marie	City.	will follow from the Regional
	Brannigan		Spatial and Economic Strategy
			allocations.
		2. Lands in addition to phase 2 lands will be	2-3) The amount and location of
		required and strategic reserve lands are the most	land zoned for residential use will
		suitable.	be assessed in the context of:
			a. The core strategy

		3. Land zoned "Strategic Reserve proximate to St.	b. Existing phase 1 and 2
		Lukes and Aut Even are most suited for	lands
		residential with a nursing home element where	c. Availability of services
		people can downsize to low density site.	d. Requirements of the NPF
			e. Vacant land
			f. Extant permissions.
CDP37	Port of	1. CDP should recognise the Port of Waterford as	1. The County Development Plan
	Waterford	a Nationally significant port and support it	will support Belview Port and its
	(Frank	meeting its share of Irelands's future capacity	strategic objectives for future
	Ronan)	requirements and responding to the changing	growth (increased capacity) and
		trading and logistics environment (Brexit)	flexibility whilst responding to a
			changing trading environment
			post Brexit.
		2. Align the plan with the POW Masterplan 2019-	2. The Planning Authority will
		2044 and ensure that policies are aligned with the	ensure that the policies contained
		provisions of the Masterplan, support the	in the Port Masterplan, as far as is
		provision of the necessary infrastructure and	practicable , are aligned with the
		acknowledge the port as a driver for the South	CDP. The CDP will align its
		East.	policies with the MASP and the
			RSES in this regard.
		3. Recognise Belview's location in the Waterford	3. The issue of flexibility in terms
		gateway, provide policies that will promote	of land use under current zoning

		growth and consider greater flexibility in land	will be dealt with at Local Area
		uses under current zoning with potential for	Plan level. A new Local Area Plan
		more commercial use at Marine Point.	was adopted in 2017 and will be
			reviewed in accordance with the
			MASP and RSES when required.
			Any changes will be made
			through a Material alteration to
			the plan. Should policy changes
			for zonings be required, it can be
			considered at such material
			alteration stage.
		4. Include policies that refer to the importance of	4. Such objectives will be
		rail freight to deliver economic and	considered in accordance with the
		environmental benefits to the area.	adopted RSES and MASP
			objectives.
CDP38	John	1. Recommends that the new CDP extends the	1. A strategic approach will be
	Woods	area designated as suitable for wind energy	taken to Wind Energy
		development to include:	Development, and this should
		a. marginal uplands not suited for	inform which areas are suitable or
		agriculture or forestry,	unsuitable for wind farm
		b. within close proximity to electrical	development.
		substations (within 5km) that have	
		capacity and	
		c. areas that allow good separation distances	

			between houses and turbines and are	
			located outside areas of high amenity or	
			ecological significance.	
CDP39	Kevin Cox	City	1. That adequate convenience retail floorspace be	1-4. A revised retail strategy will
	(Tesco		allocated to Kilkenny City and that appropriate	be part of the making of the new
	Ireland		lands be zoned for such a development. It is also	Kilkenny city and County
	(GVA))		submitted that more flexible zoning should be	Development Plan. The issues
			provided to allow for sites to come forward over	raised in this submission along
			the life of the proposed Plan. This would be an	with additional consultation with
			appropriate solution provided the sites are	local retailers will inform the
			consistent with the sequential test outlined in the	strategy.
			Retail Planning Guidelines, April 2012.	
			2. That these zonings be considerate of the site requirements of retailers and ensure that a modern convenience store can be developed on such sites. As outlined above this includes ensuring that sufficient car parking and servicing access can be provided to the site.	
			3. That policy is provided to facilitate the delivery of a modern retail convenience unit including the provision of a modern back of house solution that will allow for a high quality store which will	

improve the attractiveness of the City. 4. The submission includes in detail: Comparison with other towns of smaller size indicates that there is a lack of retail facilities in Kilkenny compared to other settlements as well as a lack of competition. The population is however expanding and more retail should be accommodated to prevent leakage either by allocating sites in and around the city centre or by making zonings more flexible. Tesco had been trying to locate to Kilkenny but was unsuccessful due to a lack of adequate sites. Convenience retailers have minimum requirements. These include extensive open areas of floor space with associated car parking. Other factors to consider are: o Quality of the public realm Retail layout achievable Traffic management and movement strategy Servicing deliveries Height/mix of uses Car parking

			 Health and safety 	
			 Back of house areas 	
CDP40	Bridget	County	1. To modify street litter bins to stop people	1. The operation of litter bins is an
	Murphy		putting household waste in same.	operational matter will be
	(Ballyragg			referred to the relevant section for
	et			consideration.
	Developm		2. The Planning Authority should work with the	
	ent		HSE to upgrade the Ballyragget medical centre,	2. The Plan will contain objectives
	Associatio		which requires an urgent upgrade.	for Health Care provision as
	n)			appropriate.
CDP41	Irish Wind	County	1. Submission provides an industry perspective	1. A strategic approach will be
	Energy		on wind energy and makes ten policy	taken to Wind Energy
	Associatio		recommendations for shared ownership	Development, and this will
	n (Helen		approaches to wind farms in which it believes	inform which areas are suitable or
	Ellis)		LA's can play a big role. IWEA believes Kilkenny	unsuitable for wind farm
			can play a strong role in meeting National	development. The review of the
			objectives whilst benefitting its communities and	Wind Energy Development
			the Council.	Strategy will consider all these
				issues raised.
CDP42	Helen Ellis		As per P41 above.	N/A
	(Duplicate)			
CDP43	David	County	1. Submission sets out the history of the Airport,	1-5. The Current Development
	Byrnes		that it has been supported by the County	Plan, under Section 11.5.1,
	(Kilkenny		Development plan and should be continued to be	expresses support for the
	Airport/S		supported by the plan.	development of Kilkenny

	kydive		2. The airport is the only means of air access in	aerodrome. The carrying out of
	Ireland		the county for fixed wing aircraft and helicopter s	aviation sports activities at the
	and Irish		and facilitates various bodies and business.	airport has been deemed to
	Skydiving		3. It is possible that with the advancement in	require planning permission by
	club)		drone technology the airport will be increasingly	An Bord Pleanála. This is
			used for same in future, with various	currently subject to legal
			opportunities that would accompany such use,	proceedings in the High Court. It
			such as research, training and storage.	is recommended to await the
			4. The airport is the only aviation sports centre in	outcome of the legal proceedings
			the county and its location close to the city makes	before making a final decision on
			it suitable for aviation tourism.	future policy at the airport.
			5. The submission states that various	
			opportunities exist at the airport for pilot training	
			and aviation maintenance as well as to co-operate	
			with Carlow IT on education and training.	
CDP44	Tom and		1. Issues related to zoning of lands and cannot be	N/A
	Mary		considered under this report.	
	Nolan			
CDP45	Thomasto	County	1. Issues related to Thomastown in particular.	1. The issues raised in the
	wn		(This submission was also made to the pre draft	submission relate to Thomastown
	Communit		Thomastown LAP issues paper)	and can be considered in detail in
	y Network			the review of the Thomastown
				Local Area Plan which has
				recently commenced. Reference
				will be made in the county plan if

				required. The submission was
				also submitted to the issues paper
				to the Thomastown Local Area
				Plan and will be dealt with in
				detail under that plan.
			2. Issues raised related to the County includes:	2. This initiative can be
			 There needs to be a more proactive 	progressed via the
			approach to the development of rural	implementation of the Kilkenny
			tourism in County	Tourism Strategy 2017-2022 and
			 Kilkenny such as initiatives in 	the Local Economic and
			geographical areas, for example the	Community Plan. These plans
			triangle of the towns/villages of	will be supported in the County
			Thomastown/Inistioge/	Development Plan.
			Graiguenamanagh all have accessibility to	
			the river and beautiful countryside. They	
			should be linked in terms of activities,	
			rural transport and marketing activities	
			and sold as a product (for example the	
			triangle of South Kilkenny).	
CDP46	Southern	City	1. The County Development Plan should be	1-9. Development Plan objectives
	Regional	and	consistent with the Regional Spatial and	and strategies will be guided by
	Assembly	County	Economic Strategy and all section 28	the Core Strategy which in turn
			guidance.	will be based on National and
			2. The Core Strategy should be evidence-based	Regional Policy guidance

and set out a clear Settlement Strategy and Settlement Hierarchy which is consistent with the Regional Settlement Strategy and population targets to be contained within the RSES.

- 3. There should be clear alignment of the housing, settlement, economic and retail objectives of the Draft Plan and its Core Strategy with the Regional Planning Guidelines, as far as is practicable and its successor, the RSES. The Draft Plan should also seek to prepare and incorporate a Joint Retail Strategy with Waterford City and County Council in accordance with the Retail Planning Guidelines and any additional requirements of the RSES and Waterford MASP.
- 4. The Draft Plan should incorporate policy objectives relating to compact growth such as infill development, improved liveability and greater use of derelict or underused land and buildings as part of a wider urban generation strategy to underpin the Core strategy and Settlement Strategy to be formulated in the Draft Plan.

contained in both the National Planning Framework (NPF) and the Regional Spatial and Economic Strategy (RSES), including the Waterford Metropolitan Area Strategic Plan (MASP). The Plan will focus on urban compact growth, strengthen rural development, identify infrastructure priorities, promote sustainable transport strategies and address other imperatives such as protecting natural and built heritage, facilitating higher education and promoting tourism. The plan will comply with all statutory requirements and ministerial guidance, including Flood Risk Assessment, Strategic Environmental Assessment (SEA) and Appropriate Assessment (AA).

			T
	5.	The Regional Assembly will seek to work	
		closely with the local authority in	
		identification of strategic housing and	
		employment locations and infrastructure	
		priorities for the area as part of preparation of	
		the Waterford MASP for inclusion in the Draft	
		Kilkenny County Development Plan.	
	6.	The Draft Plan should contain objectives for	
		sustainable transportation.	
	7.	The Port of Waterford at Belview is	
		considered to be a National and Regional	
		Asset,	
	8.	The development of the Higher Educational	
		Institutes in the South-East as key regional	
		drivers.	
	9.	To support and facilitate economic	
		development including tourism.	
	10). For rural development which are consistent	
		with the RSES and the NPF focus on	
		'Strengthening Rural Economies and	10-14. Noted for incorporation
		Communities' (NSO 4)	
	11	. Relating to climate action from the <i>National</i>	
		Mitigation Plan and National Adaptation	
		Framework.	
	12	2. Compliance with the requirements of the	

			RPGs/RSES in relation to environmental management and relevant Guidance from the Department in relation to Flood Risk Assessment, Strategic Environmental Assessment, Appropriate Assessment, the Water Framework Directive and all relevant EU Directives. 13. Objectives for the protection of the environment including natural and built heritage. 14. The thematic approach to the Development	
			plan should also reflect the focus of National Strategic Outcomes (NSOs) in the NPF and the	
			regional implementation of wider the NPF	
			policy framework in the forthcoming RSES.	
CDP47	Brian	County	1. The Area Action Plan for Mount Juliet is a sub	1. A non statutory Action Area
	Coleman		plan of the County Development Plan, and this	Plan was prepared in 2000 for Mt
			should become the focus of a specific public	Juliet and incorporated into
			consultation exercise through the Development	subsequent County
			Plan Review process and not simply reviewed in	Development Plans in 2002, 2008,
			isolation of public opinion.	& 2014. The section on Mt Juliet
				is not being reviewed in isolation
				of public opinion. In this process
				there have been 3 submissions on

				Mt Juliet (CDP 18, 47, & 49).
P48	Roger Garland	City	The submission from Keep Ireland Open reviews all sections of the current plan and includes detailed comments on policies, objectives and areas that they suggest be amended. A broad summary of the types of issues raised in the submission are outlined below (see submission for full details); 1. The submission states that the introduction to the plan should address requirements/relationship to Planning and Development Act 2000, National and Regional Plans, Policies and Strategies and Guidelines, reference to two year review and a statement in accordance with Section 28 of the Planning and Development Act 2000. The Plan should include a separate statement which demonstrates that the plan is consistent with the protection and conservation of the environment in accordance with Sec 10(1D) of the Planning and Development Act 2000 (amended). 2. Submission includes numerous requests for	1-13. The submission draws correlations between other plans in terms of best practise. All the points made in the submission will be investigated to ensure that the plan is based on best practise. The submission supports the facilitation, encouragement, enhancement, expansion and promotion of a networks of recreational trails by creating and linking green and blue ways and expanding rights of way. The plan will consider all the points made
			formatting changes to the plan regarding the	and will, where appropriate,

location of various policies/objectives within the plan.

- 3. Provide an index within the plan as recommended by the Development Plan Guidelines.
- 4. Requests that the format of the new plan revert back to the 2008 format
- 5. Appendix should include a contents section
- 6. Include a policy in the Plan that the council 'will actively strive to secure the financial resources required to implement the policies and objectives of the Plan.
- 7. Suggests that plan should include a complete listing of public rights of way, walking routes as prospective rights of way, should be protected.
- 8. Suggests that a strategy to underpin funding for the development and extension and enhancement of walking/cycling trails including Greenways etc should be provided for within the plan.
- 9. Suggests that the Council employ a Walks Officer and establish a Recreational Trails Committee to plan, develop and implement a recreational trail network throughout the

promote the further expansion and linking of multiple routes in order to support recreation, tourism and healthy living. The pursuit of funding for the implementation of any adopted measures will be promoted by the plan.

county in association with relevant stakeholders, landowners and community interest groups and develop a recreational Trails Plan within the lifetime of the Plan.

- 10. Suggests a policy to promote, facilitate and encourage the development, enhancement and expansion of safe cycling facilities and cycle routes by facilitating the construction of cycleways and to promote and incorporate the objectives contained within the Governments National Cycle Policy Framework.
- 11. Suggests also the inclusion of a policy to support and promote activity tourism through the development of a comprehensive network blueways greenways, and other recreational opportunities linking parks and public open spaces to regional and national Greenway Networks and work with the NTA, local tourism bodies, FI, adjoining councils and all stakeholders to develop a co-ordinated approach to the selection, delivering and servicing of future greenway to facilitate the spread of parkland into urban areas and to achieve improve external linkages
- 12. Suggests the inclusion of a policy to In

accordance with the provisions of either Sections 206 or 207 of the Planning and Development Act 2000 encourage and facilitate the creation of additional rights of way and extend existing ones by investigating named areas to facilitate the development of waymarked ways and looped walks, by undertaking a review/survey of green links and cycling routes and by bringing forward proposals within two years of the adoption of the Plan, either by agreement or by the use of compulsory powers, for the creation of public rights of way particularly in areas of high amenity and recreational importance and to the Rivers Nore, Suir and Barrow, the uplands, lake shores, river banks, forests, heritage and scientific sites, areas of historic or archaeological importance, National Monuments, to create a meaningful network.

13. Suggests a Green Infrastructure policy be included to protect, conserve, maintain, manage, facilitate, improve and enhance the green infrastructure network in consultation with relevant stakeholders by resisting and restricting development that would damage,

		degrade, fragment or prejudice it and recognise its health benefits and environmental value through the integration of GI planning and development in the planning process.	
CDP49	Elva	This submission seeks that:	
	Phelan	1. The Plan deliver housing that will enable growth to support the local economy in a sustainable manner, such as focusing sites for housing in and adjacent to towns and villages in the interests of efficient and sustainable infrastructure delivery, including unities, waste management, social infrastructure and telecommunications. Sprawling development should be resisted.	1. Sustainable development, and promoting compact growth in the interests of the vitality and viability of settlements, is a cornerstone of the Plan.
		 The growth of small enterprises and an increasing level of flexible and home working needs to be supported with the required infrastructure needed to allow this type of economic activity to grow. The Plan should actively protect Kilkenny's tourism assets to ensure their long term contribution to the tourism economy, such as Kilkenny City Centre. The Plan should 	 2. Policies for the support and development of broadband, including the national Broadband Plan will be contained in the Plan. 3. Tourism is regarded as one of the key economic drivers for the City and County. The Plan will seek to maximise tourism

			promote retail, restaurants and the city's night	in both the city and county in
			life and housing. Change of use from	a sustainable manner. The
			commercial to residential should be	Plan will contain measures to
			considered as commercial vacancy rates are	enhance the vitality and
			high.	viability of the City centre.
				4. The concerns raised will be
				considered and addressed in
			4. The County Plan should actively plan for the	the review of the policies in
			protection of Mount Juliet, from the	relation to Mount Juliet estate.
			overdevelopment of private housing, and	
			resist further residential development.	
CDP50	Kidco		1. Advocates the development of advanced	1. The Plan will ensure that zoned
			facility in Loughboy or Purcellsinch to attract	lands are available for potential
			Foreign Direct Investment (FDI) companies to	FDI and other companies wishing
			Kilkenny or other companies that have outgrown	to relocate to Kilkenny.
			their premises in Dublin, Cork or other locations.	
CDP51	Simon	County	1. Submits that the CDP has a vital role to play in	1. A strategic approach will be
	Carleton		the planning for renewable energy and notes that	taken to Wind Energy
	(Galetech		the 2006 Guidance is clear that planning	Development in accordance with
	Energy		authorities must prepare and adopt polices	Government policy and Section
	Services)		maximise the contribution wind energy can make	28 Departmental Guidance, which
			in meeting overall EU targets. Requests that	will inform which areas are
			KKCoCo remain positively disposed towards the	suitable or unsuitable for wind
			provision of renewable energy.	farm development. The review of
				the Wind Energy Development

			Strategy will be compliant with
			all legislative requirements.
CDP52	Three	1. The following development standards are	1. Noted, Climate change is one of
	Counties	recommended:	the cross-cutting issues of the
	Energy	o Home EV points	Plan, and will inform the
	Agency	o Home EV pointso LED streetlights	development of policies in
	(3CEA)	o Thermal bridging and airtightness tests	relation to every sector. The Plan
		should be carried out on all new	will deal with all aspects of
		developments	renewable energy, however
		District Heating – Large developments	detailed assessments of buildings
		proposed for Kilkenny should consider	are specified under Part L of the
		a renewable district heating system, -a	building Regulations, which will
		feasibility study should be carried out	be referenced in the plan.
		on each development to allow for this.	2. The Plan will support
		2. Support Scheme Renewable Heat – Will require	renewable energy schemes in
		planning approval pre- scheme application.	appropriate locations.
		Planning process is now a critical path under all	
		new Irish Energy projects.	3. These objectives will all be
		2. The Plan should every out the community	considered under the various
		3. The Plan should support the community,	chapters and incorporated as
		citizen (Prosumer – the producing consumer),	relevant in the Plan's
		SMEs and Industry and should engage in the energy transition, supporting renewables, Data	Development Management
		centres, smart technologies and energy tech and	Standards. A review of the wind
		certifies, smart technologies and energy tech and	energy strategy for the county

softwares (this would support jobs growth). will be undertaken and objectives Strategic Objectives to support the following to consider other forms of renewable energy will be will be required: considered for inclusion. Data Centres should be considered strategic. o Supporting the Energy Transition should be a strategic objective. o Energy Efficiency in all buildings, New and Existing o Community Renewable Energy should be supported in planning. o Wind Energy - Onshore - The mapping used previously should be revised to include lower wind speeds in line with new and future technology. o Wind Energy - Offshore or Tidal -Belview / River Suir port are for consideration on tidal energy technologies. Bio Gas - Gas to grid from agri residue (slurries etc) should be considered as a strategic objective. o Pyrolysis - Gasification of biological

materials.	
o Hydrolysis – Use excess renewable	4. Planning exemptions are
electricity to convert water to	contained in legislation and
Methane and inject to gas grid.	cannot be provided for under the
 Waste to Energy – incineration 	plan. The Plan will support the
4. The plan should support:	current building regulations and
4. The plan should support.	will promote energy efficiency in
o Rooftop PV - Increase the planning	new buildings.
exemption to support increased	
distributed generation on rooftop.	
o PV - Ground Mounted - Continue	
to support suitable Developments	
in accordance with existing policy.	
o Energy Efficiency:	
Sustainable Energy Zones/Low	
Energy Neighbourhoods	5. EV infrastructure and other
o Increasing amount of renewables	energy sources for transportation
and energy efficiency in new	will be contained in the mobility
commercials buildings - The	managements plan for the City.
current building regulations limited	The Mobility Management Plan
5. The Plan should support the following transport	will be incorporated in the Plan
and mobility measures:	following review.
EV charging infrastructure – The current alactric valida sharging infrastructure is	
electric vehicle charging infrastructure is	

quite poor across Kilkenny. New commercial developments such as cinemas, retail, hotels, industrial parks etc. should incorporate electric vehicle charge points. Consideration of publicly owned parks and other opportunities also need to be considered. Compressed Natural Gas for transport. Filling stations on strategic infrastructure nodes • CHP for Biomass – future supports on rural energy demand meeting urban energy supply. • Public Transport - the public's access to low carbon mobility development. Reference city bus programme and learnings from the Kilkenny iRoUTE partnership report from July 2017. Car free City Centre - The consideration for a car free city should be made for Kilkenny City, the use of a park and ride system and shuttle service on the ring road. 6. Climate Change: The Development Plan 6. The provision for climate should take account action on climate change change is a mandatory objective adaption also. of the Development Plan process 7. Job growth in the Smart Energy Sector for and has been identified same as a

			- Equipment	cross cutting issue.
			- Services	7. The Smart Energy Sector as a
			- ICT	component of the energy sector
			- Software	will be supported by the plan.
			8. The submission cites the South Tipperary 2013 Renewable Energy Plan as an exemplary Plan.	8. Noted.
CDP53	Owen	City	Guiding principles:	
	Shinkwin,	and		
	National	County	1.In larger urban areas land contiguous to	1-4. The Planning Authority is
	Transporta		existing zoned lands should be prioritised for	committed to the implementation
	tion		zoning.	of the National Planning
	Authority		2. Residential development should be carried out	Framework's Strategic Outcomes
			sequentially.	which supports compact growth
			3. Larger scale trip intensive developments (office	with infill development of
			and retail) should be located centrally.	brownfields lands and a modal
			4. Planning should promote walking and cycling	shift towards more sustainable
			and locate public utilities and schools so the use	transport patterns, focussing on
			of cars are minimised and walking and cycling	walking and cycling.
			maximised.	5-7. The Plan will continue to
			5. The strategic function of National roads should	support the strategic function of
			be maintained. National Strategic Outcome 2 of	roads. The Plan will review
			the NPF requires the maintaining of the strategic	development standards,
			capacity and safety of the National Roads	including transport/parking
			Network including planning for future capacity.	standards and reference all

	relevant NTA guidance on travel
6. All non residential developments should be	plans.
subject to maximum parking standards and	
parking should be considered on an area wide	
basis.	8.Noted
7. Travel plans for schools and major employers	
should be conditioned in planning permissions	
and carried out in a manner consistent with NTA	
guidance.	9-11. The Plan will review rural
8.Submission confirms the proposed bus routes	development policy against the
and states that the effectiveness of the service will	objectives of the National
depend on how the city's expansion is achieved	Development Plan, including the
in the current settlement boundary.	importance of transport.
9. The rural economy should be supported trough	
improved local connectivity to services. Rural	
areas should be guarded against urban generated	
activities.	
10. NTA will develop local rural link programme	
by;	
 Seeking integration with other other 	
services including HSE and school services	
 Ensure that fully accessible vehicles are 	
used, the customer experience is enhanced	
and more children and young people use	
the service	

11. The plan should acknowledge the social and	12-13. National guidelines will be
economic connectivity role transport can play in	referenced in the Plan where as
connecting small villages/rural areas with larger	required.
towns	_
12. Development objectives should reference the	
Spatial Planning and National Roads guidelines	
(2012).	
13. National Strategic Outcome 2 of the NPF	
requires the maintaining of the strategic capacity	14-15) The Plan will review
and safety of the National Roads Network	development standards,
including planning for future capacity.	including transport/parking
14. Specific policies should be included on cycle	standards and will reference all
parking, both within the urban realm and in	relevant guidance.
private developments. The NTA recommends	
Dun Laoghaire Rathdown's guide called "Cycle	
Parking and associated cycle facilities for new	
Developments"	
15. The NTA recommends that the Development	
Plan be informed by the following guidance	
documents:	
The National cycle manual	
Permeability best practice guide	
Achieving affective workplace travel plans	
Workplace travel plans for implementers	

			Toolkit for school travel	
			Guidance Notes on Area Based Transport	
			Assessments (NTA and TII)	
CDP54	Paudie	County	1. Submission relates to the proposal for an eco-	1. There will be a chapter on
	O'Neill		village and highlights reasons why eco-villages	Rural Development in the Plan
			are sustainable models for development.	and this will address climate
				change, as one of the cross-
				cutting issues, amongst other
				issues and will consider the
				inclusion of policies and
				objectives regarding the
				provision of appropriately
				located settlements within the
				County.
CDP55	Departme	County	1. This states that the Department has no	1. Noted.
	nt of		comment.	
	Agricultur			
	e			

4 Chief Executive's Policy Recommendations

4.1 Introduction

This part of the report sets out recommendations on the broad policies to be included in the Draft Development Plans. It is presented mainly as a response to the issues raised in the public consultation process and submissions. The statutory objectives of the Planning and Development Act 2000 (as amended) must also be followed. These objectives are set out in Appendix B of this Report.

The Draft Plan will have regard to the objectives of the Government and Ministers Guidance issued on behalf of the Government. With regard to these, some of the principal documents and guidelines are set out at Appendix C.

It must be stated that the recommendations set out in the following pages are not the precise wording of policies that will be included in the Draft Development Plans, they are indicative of the policies that will be included.

4.2 Recommended Policies to be inserted into the Draft City and County Development Plan

Vision for the City and County

It is recommended that the Development Plan in formulating policies, will focus on achieving the strategic outcomes of the National Planning Framework at local level by:

- promoting compact growth
- promoting enhanced accessibility, including improved and reliable public transport
- strengthening the rural economy
- enhancing amenities and heritage
- supporting a transition to sustainable energy
- ensuring the sustainable management of water and environmental resources
- facilitating the drive towards quality childcare, education and healthcare

This implies putting in place local and regional policies that would support these outcomes. Kilkenny will align policies with the Regional Spatial and Economic Strategy and will take a long term view for the optimum and sustainable development of the city and county.

As was the case in the previous Development Plan (2014-2020), the plan will continue to support, through relevant policies and objectives, five themes for economic development which are:

- 1. Third Level education and research
- 2. Agri-business
- 3. Tourism
- 4. Life Sciences & Pharmaceutical industry
- 5. Internationally Traded/Financial/Corporate Services

The vision for the city and county is for vibrant and attractive places for people to live, work and visit. Compact growth, the modal shift away from the car towards public transport and the improved production of sustainable energy will all support the spatial philosophy, which has sustainability, the promotion of public health and the warding off of climate change at its core.

Settlement Hierarchy

As the administrative centre of the count, Kilkenny City remains the largest settlement in the county and will remain the focus of the plan as a significant economic driver. It is recommended that the settlement hierarchy follow that as outlined in the current development plan with a focus on the City and the larger rural towns, whilst recognising that although the Ferrybank area is the second largest settlement within the county, it will now be included in the Waterford Metropolitan Strategic Plan (MASP).

Infrastructure

In order for development to take place infrastructure is necessary. The Council will, through the efficient management of a wide range of engineering services and infrastructure, seek to provide for the sustainable social and economic development of the county. The coordination of infrastructure provision with Agencies such as Irish Water remains a priority.

Transport and connectivity

Transport plays a central role in the economy. The development of an efficient strategic transport system in line with national policy is essential to the future economic, social and physical development of the county. Transport policy and planning and land use policy are fundamentally linked. It is recommended that the plans make provision for an efficient strategic transport network in line with National and Regional objectives.

Heritage

Heritage (both built and natural) is an important asset in the city and county which supports biodiversity, agricultural, tourism and recreation. It is

recommended therefore that the draft Development Plans provide an adequate policy context to protect and enhance the heritage of the city & county.

Universal Design approach

It is recommended that the local authorities promotes a policy of universal design for future development within the City and County. Universal design places human diversity at the heart of the design process so that buildings and environments can be designed to meet the needs of all users. It is about achieving good design so that people can access, use and understand the environment to greatest extent and in the most independent and natural manner possible, without the need for adaptation or specialised solutions. Given the wide diversity of the population a universal design approach which caters for the broadest range of users from the outset can result in buildings and places that can be used and enjoyed by everyone.

High Standards of design

It is recommended that the Council should foster a high standard of design and layout for new development in the county through its policies and development management..

Housing, Community and Education

The facilitation of sustainable housing provision will remain a priority for the plan. The timely provision of housing proximate to job opportunities allows recruits to settle within the community and so strengthen the social fabric of the community. It is recommended that the Plans promote the building of such strong, inclusive communities as a key element in achieving sustainable development objectives. Sustainable communities require not only economic development, but also provision of and access to education, health and community support services, amenities and leisure services and a good quality built environment.

Environment

The Plans should focus on the highest standard of environmental quality for the City and County. This is important in connection with the expansion and development of food production within the county. Consumers require a high standard of environmental quality when it comes to production of food. High environmental standards therefore are very important in support of the development of agri-business as a driver of economic growth.

Rural Development

Rural areas have a vital contribution to make to the achievement of balanced regional development. Rural development involves utilising and developing the economic resources of rural areas, particularly in agriculture and food, marine, tourism, forestry, renewable energy, enterprise and local services, while at the same time capitalising on and drawing strength from vibrant neighbouring urban areas. In this way rural and urban areas are seen as working in partnership, rather than competing with each other. The plan will continue to have a large rural development focus and will support district towns in their roles as services centres for the rural hinterland and will target the reenergization of the cores of smaller towns and villages. The plan will accommodate the need for the provision of rural housing, whilst, together with infrastructure agencies, supporting the "new homes in small villages" initiative. It is recommended that the plan provide policies and objectives for the continued sustainable development of rural communities without compromising the physical, environmental, natural and heritage resources of the County.

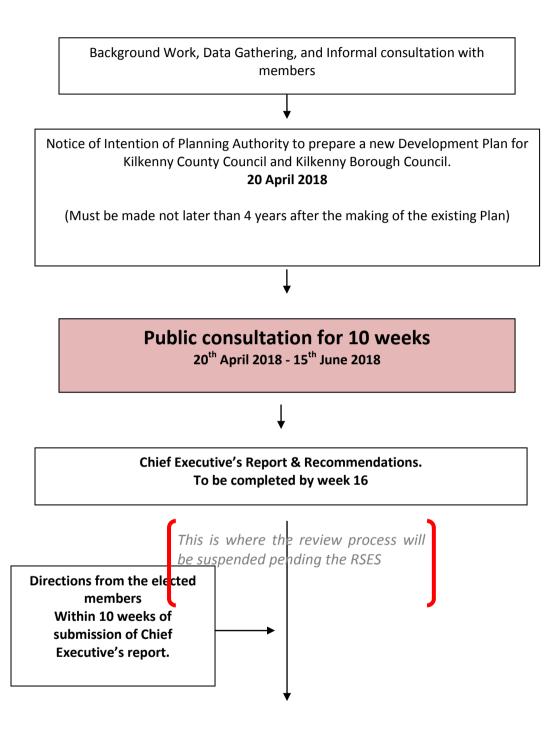
Arts / Culture

It is well recognised through documented research that the Arts and Culture has a significant economic and social benfit to the City and county. ~The nurturing and promotion of Arts and Culture can pay significant dividends in terms of its contribution towards the general wellbeing of the community. It is recommended that the development plans give due recognition to arts and culture through a set of appropriate policies and objectives to support and develop arts and culture within the city and county.

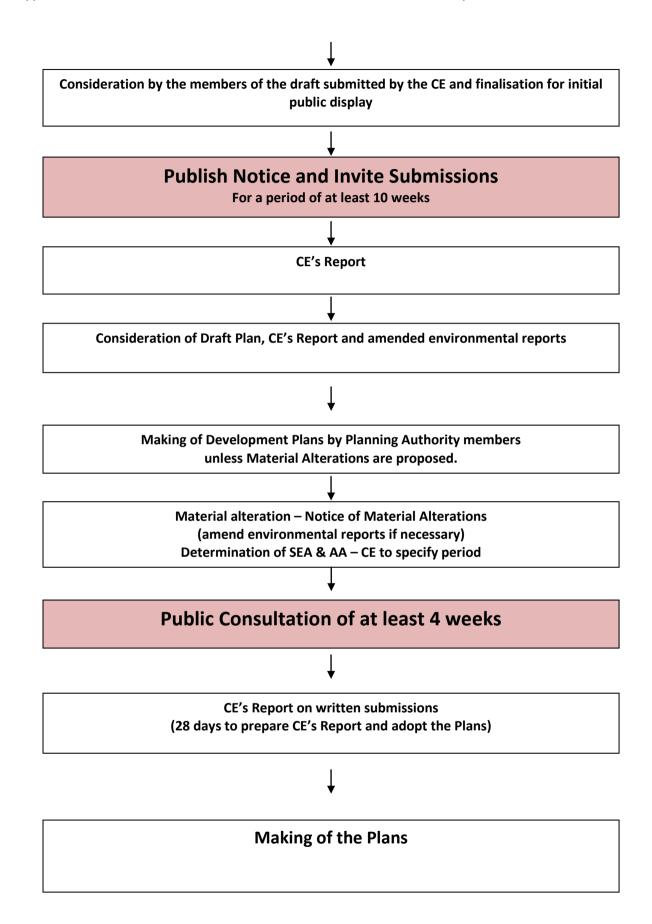
APPENDICES

Kilkenny City & County Development Plan 2020- 2026 Chief Executive's report on Pre-Draft Public Consultation

Appendix A - Timeframe



Preparation by the CE of the Draft Plan and environmental reports



Appendix B - List of Plan objectives

A development plan shall include objectives for:

- (a) the zoning of land
- (b) the provision or facilitation of the provision of infrastructure including
 - (i) transport, energy and communication facilities,
 - (ii) water supplies, and waste water services,
 - (iii) waste recovery and disposal facilities and
 - (iv) any ancillary facilities or services.;
- (c) the conservation and protection of the environment including, in particular, the archaeological and natural heritage and the conservation and protection of European sites and any other sites;
- (ca) the encouragement, pursuant to Article 10 of the Habitats Directive, of the management of features of the landscape, such as traditional field boundaries, important for the ecological coherence of the Natura 2000 network and essential for the migration, dispersal and genetic exchange of wild species;
- (cb) the promotion of compliance with environmental standards and objectives established
 - (i) for bodies of surface water,
 - (ii) for groundwater,
- (d) the integration of the planning and sustainable development of the area with the social, community and cultural requirements of the area and its population;
- (e) the preservation of the character of the landscape, including the preservation of views and prospects and the amenities of places and features of natural beauty or interest;
- (f) the protection of structures, or parts of structures, which are of special architectural, historical, archaeological, artistic, cultural, scientific, social or technical interest;
- (g) the preservation of the character of architectural conservation areas;
- (h) the development and renewal of areas, identified having regard to the core strategy, that are in need of regeneration, in order to prevent
 - (i) adverse effects on existing amenities in such areas, in particular as a result of the ruinous or neglected condition of any land,
 - (ii) urban blight and decay,
 - (iii) anti-social behaviour, or

- (iv) a shortage of habitable houses or of land suitable for residential use or a mixture of residential and other uses;
- (i) the provision of accommodation for travellers, and the use of particular areas for that purpose;
- (j) the preservation, improvement and extension of amenities and recreational amenities;
- (k) the control of establishments under the Major Accidents Directive
- (l) the provision, or facilitation of the provision, of services for the community including, in particular, schools, crèches and other education and childcare facilities;
- (m) the protection of the linguistic and cultural heritage of the Gaeltacht including the promotion of Irish as the community language, where there is a Gaeltacht area in the area of the development plan;
- (n) the promotion of sustainable settlement and transportation strategies in urban and rural areas including the promotion of measures to—
 - (i) reduce energy demand in response to the likelihood of increases in energy and other costs due to long-term decline in non-renewable resources,
 - (ii) reduce anthropogenic greenhouse gas emissions, and
 - (iii) address the necessity of adaptation to climate change; in particular, having regard to location, layout and design of new development;
- (o) the preservation of public rights of way which give access to seashore, mountain, lakeshore, riverbank or other place of natural beauty or recreational utility, which public rights of way shall be identified both by marking them on at least one of the maps forming part of the development plan and by indicating their location on a list appended to the development plan, and
- (p) landscape, in accordance with relevant policies or objectives for the time being of the Government or any Minister of the Government relating to providing a framework for identification, assessment, protection, management and planning of landscapes and developed having regard to the European Landscape Convention done at Florence on 20 October 2000.

In addition, a development plan may include additional objectives relating to:

- Location and pattern of development
- Control of areas and structures
- Community facilities
- Environment and amenities
- Infrastructure and transport

For full details, see Section 10 and the First Schedule of the Planning and Development Act, 2000, as amended.

Appendix C - List of documents to be considered

Appropriate Assessment of Plans and Projects in Ireland - Guidance for Local Authorities, DoEHLG & NPWS (2009)

Architectural Heritage Protection, Guidelines for Planning Authorities, DoEHLG (2004)

Best Practice Urban Design Manual, DoEHLG (2009)

Childcare Facilities Guidelines, DoELG (2001)

Development Contributions - Draft Guidelines for Planning Authorities, DoEGLG (2012)

Development Management Guidelines, DoEHLG (2007)

Development Plan Guidelines, DoEHLG (2007)

Development Plans of adjoining Planning Authorities, Various

Guidelines for Planning Authorities and An Bord Pleanála on carrying out Environmental Impact Assessment, Government of Ireland, 2018 Implementing Regional Planning Guidelines-Best Practice Guidelines, DoEHLG (2010)

Implementation Roadmap for the National Planning Framework, Government of Ireland, 2018

Landscape and Landscape Assessment, DoELG (2000)

National Inventory of Architectural Heritage, Survey of County Kilkenny National Spatial Strategy 2002-2020, DoEHLG

Project Ireland 2040, National Planning Framework, Government of Ireland, 2018

Quarries and Ancillary Activities, DoEHLG (2004)

Regional Planning Guidelines for the South East Region 2010-2022, SERA (2010) Retail Planning Guidelines, DoECLG (2012) Retail Design Manual, DoECLG (2012)

Sustainable Residential Developments in Urban Areas - Guidelines for Planning Authorities, DoEHLG (2009)

Section 261A of Planning & Development Act 2000 - Guidelines, DoECLG (2012)

Section 261A of Planning and Development Act, 2000 Supplementary Guidelines, DoECLG (2012)

Spatial Planning and National Roads Guidelines, DoECLG (2012)

Strategic Environmental Assessment (SEA) Guidelines, DoEHLG (2004)

Sustainable Rural Housing Development Guidelines, DoEHLG (2005)

Sustainable Urban Housing: Design Standards for New Apartments Guidelines for Planning Authorities DoECLG, 2015

Telecommunications Antennae and Support Structures, DoE (1996)

The Planning System and Flood Risk Management - Guidelines for Planning Authorities, DoEHLG (2009)

The Planning System and Flood Risk Management - Guidelines for Planning Authorities - Technical Appendices, DoEHLG (2009)

Tree Preservation Guidelines, DoE (1994)

Water Matters, South Easter River Basin Management Plan 2009-2015, South Eastern River Basin District

Waste Management Plan for the South East Region

Waterford Planning and Land Use Transportation Study, Atkins (2004)

Wind Energy Development Guidelines, DoEHLG (2006)

Appendix D - Prescribed bodies

Prescribed bodies which were notified of the review of the Development Plan under Section 11 (2) of the Planning and Development Act 2000 (as amended) in accordance with the Planning and Development (Amendment) Regulations S.I. 262 of 2011 and S.I. 476 of 2011.

Name of Body	Note if
	non-
	applicable
a) the Minister,	
b) the Board,	
c) the Minister for Agriculture, Fisheries and Food,	
d) the Minister for Arts, Heritage and the Gaeltacht,	
e) the Minister for Communications, Energy and Natural	
Resources,	
f) the Minister for Defence,	
g) the Minister for Education and Skills,	
h) the Minister for Transport, Tourism and Sport,	
i) An Chomhairle Ealaíon,	
j) the Commissioners,	
k) Dublin Airport Authority,	
1) in the case of a planning authority any part of whose	N/A
functional area is affected by the DTI Strategy, the Dublin	
Transportation Office,	
la) EirGrid	
1b) the Environmental Protection Agency	
m) ESB (Electric Ireland),	
n) Forfás,	
o) Fáilte Ireland,	
p) the Health Service Executive,	
q) the Heritage Council,	
r) the Health and Safety Authority,	
s) Inland Fisheries Ireland,	
t) the National Roads Authority,	
u) in the case of a planning authority any part of whose	N/A
functional area is situated within the functional area of the	
Shannon Free Airport Development Company Ltd., that	
Company,	
v) An Taisce — the National Trust for Ireland,	
w)any planning authority whose area is contiguous to the area of	
the planning authority that prepared the draft, i.e. Carlow	
County Council, Waterford City and County Council, Wexford	
County Council, Laois County Council, Tipperary County	
Council	
x) any local authority, including town councils, and any city and	

county development board in the area to which the draft	
relates, and	
y) the regional authority or regional assembly within whose	
region the functional area of the planning authority is situated,	
and any regional authority whose region is contiguous to the	
region of the first-mentioned authority.	
z) Irish Water	